Clongriffin to City Centre
Core Bus Corridor Scheme

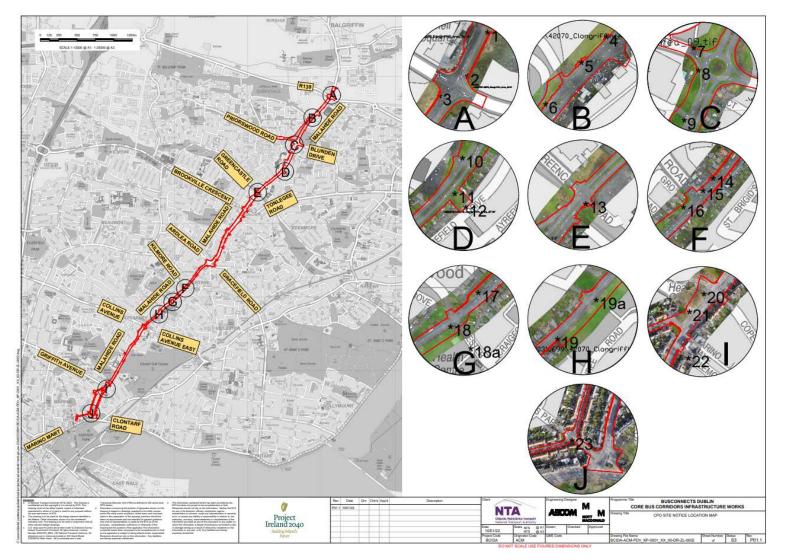
Compulsory Purchase Order

Site Notices




Clongriffin to City Centre Core Bus Corridor Scheme Compulsory Purchase Order Site Notices Locations

Clongriffin to City Centre CBC – Site Notices – Details of Locations



Location	No of A3 Notices	Fixing
1	2	To fence
2	2	To fence
3	2	To fence
4	2	To fence
5	2	To fence
6	2	Stakes
7	2	Stakes
8	2	Stakes
9	2	Stakes
10	2	Stakes
11	2	To wall
12	2	Stakes
13	2	Stakes
14	2	Stakes
15	2	Lighting column
16	2	Stakes
17	2	Stakes
18	2	To railings
18a	4	To railings
19	2	To railings
19a	4	To railings
20	2	Stakes
21	2	Stakes
22	1	To railings
23	1	Lighting column

Location A









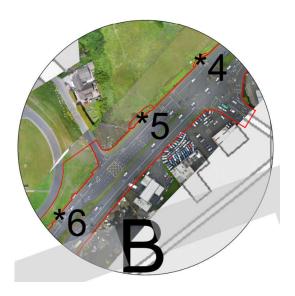


 $1 - 2 \times A3$ - Fix to fence side by side

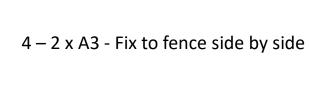
 $2 - 2 \times A3$ - Fix to fence side by side

 $3-2 \times A3$ - Fix to fence side by side

Location B










 $5-2 \times A3$ - Fix to fence side by side





6 – 2 x A3 – side by side on wooden stakes driven in to grass beyond rear edge of footway

Location C









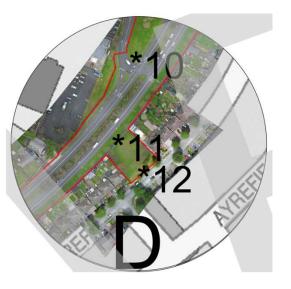


7 – 2 x A3 – side by side on wooden stakes driven in to grass beyond rear edge of footway

8 – 2 x A3 – side by side on wooden stakes driven in to grass beyond rear edge of footway / cycletrack

9 – 2 x A3 – side by side on wooden stakes driven in to grass beyond rear edge of footway

Location D







 $10-2 \times A3$ – side by side on wooden stakes driven in to grass beyond rear edge of footway

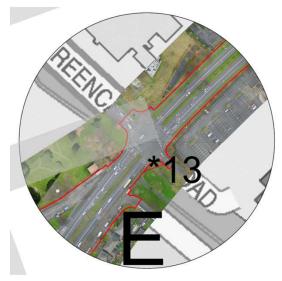


 $11 - 2 \times A3 -$ side by side fixed to wall



12 – 2 x A3 – side by side on wooden stakes driven in to grass beyond rear edge of footway

Location E

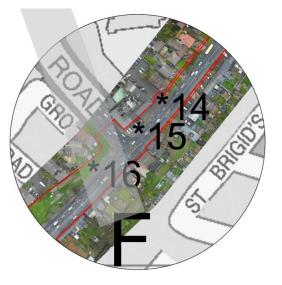






13 – 2 x A3 – side by side on wooden stakes driven in to grass immediately behind low wall facing public footway

Location F





14 – 2 x A3 on wooden stakes driven in to triangular raised grass area



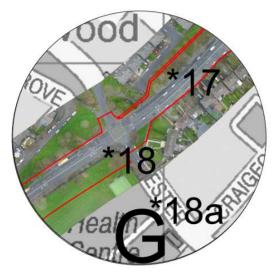
15 – 2 x A3 fixed to tall lighting column

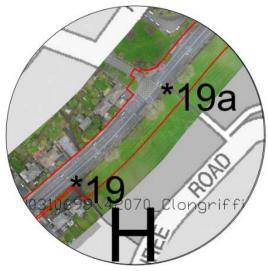




16 – 2 x A3 – side by side on wooden stakes driven in to grass beyond rear edge of footway

Locations G and H















 $17 - 2 \times A3 - \text{side}$ by side on wooden stakes driven in to grass beyond rear edge of stub wall

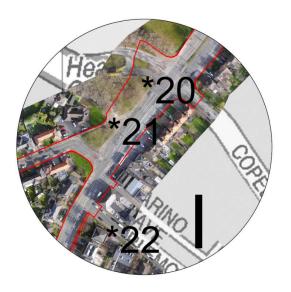
 $18 - 2 \times A3 - \text{side}$ by side - fixed to railings so visible from road

 $18a - 2 \times A3 - side$ by side & double sided and fixed back to back to railings so visible from road and park

19 – 2 x A3 – side by side - fixed to railings back to back so visible from road

 $19a - 2 \times A3 - side$ by side & double sided and fixed back to back to railings so visible from road and park

Location I











20 – 2 x A3 – side by side on wooden stakes driven in to grass beyond rear edge of footway

21 – 2 x A3 – side by side on wooden stakes driven in to grass beyond rear edge of footway

 $22 - 1 \times A3$ - fixed to railings facing public footpath

Location J





 $23 - 1 \times A3$ fixed to lamp column facing the footpath



Clongriffin to City Centre Core Bus Corridor Scheme Compulsory Purchase Order Site Notices







CLONGRIFFIN TO CITY CENTRE CORE BUS CORRIDOR SCHEME COMPULSORY PURCHASE ORDER 2022 SITE NOTICE

NOTICE IS HEREBY GIVEN THAT THE NATIONAL TRANSPORT AUTHORITY HAS MADE:

CLONGRIFFIN TO CITY CENTRE CORE BUS CORRIDOR SCHEME COMPULSORY PURCHASE ORDER 2022

WHICH IS BEING SUBMITTED TO AN BORD PLEANÁLA FOR CONFIRMATION

IF CONFIRMED, THIS ORDER WILL AUTHORISE THE NATIONAL TRANSPORT AUTHORITY TO ACQUIRE COMPULSORILY THE FOLLOWING LAND AS DESCRIBED IN PART I AND PART II OF THE SCHEDULE (SEE ACCOMPANYING EXTRACT) FOR THE PURPOSES OF CONSTRUCTION OF THE CLONGRIFFIN TO CITY CENTRE CORE BUS CORRIDOR SCHEME FOR THE PURPOSES OF FACILITATING PUBLIC TRANSPORT, AND TOGETHER WITH ALL ANCILLARY AND CONSEQUENTIAL WORKS ASSOCIATED THEREWITH.

A copy of the order and of the maps referred to in it may be seen at:

National Transport Authority
Dún Scéine
Harcourt Lane
Dublin 2
D02 WT20

An Bord Pleanála, 64 Marlborough Street, Dublin 1, D01 V902

on working days between the hours of 9:15am and 5:30pm from Thursday 07th of April 2022 to Thursday 02nd June 2022.

A copy of the order and of the maps referred to in it are also available on the National Transport Authority website for the Clongriffin to City Centre Core Bus Corridor Scheme at: www.clongriffinscheme.ie

Any objection to the order should be made in writing to An Bord Pleanála (Strategic Infrastructure Division), 64 Marlborough Street, Dublin 1, D01 V902, so as to reach the said Board before 5.30pm on the 02nd day of June 2022.

Additional information in relation to the Clongriffin to City Centre Core Bus Corridor Scheme including a copy of the Environmental Impact Assessment Report (EIAR) and the Natura Impact Statement (NIS) are also available at the above location for inspection and/or purchase (in the case of the EIAR/NIS) and for inspection and downloading on the above mentioned website. Submissions/observations may be made in writing to An Bord Pleanála in relation to (i) the likely effects on the environment of the proposed road development, if carried out, (ii) the implications of the proposed road development, if carried out, for proper planning and sustainable development in the area in which it is proposed to situate the proposed road development, and (iii) the likely significant effects of the proposed road development on a European site between **Thursday 07**th **April** and **Thursday 02**nd **June 2022.** Any submissions/observations must be accompanied by a fee of €0 (except for certain prescribed bodies) and must be received by the Board not later than 5.30 p.m. on the 2nd June 2022.

Such submissions/observations must also include the following information:

- The name of the person making the submission or observation, the name of the person acting on his or her behalf, if any, and the address to which any correspondence relating the application should be sent,
- The subject matter of the submission or observation, and

• The reasons, consideration and arguments on which the submission or observation is based in full (Article 217 of the Planning and Development Regulations 2001, as amended, refers)

Submissions/observations can also be made on the An Bord Pleanála website at the following address: https://online.pleanala.ie/en-ie/sid/observation. Any enquiries relating to the application process should be directed to the Strategic Infrastructure Development Section of An Bord Pleanála (Tel. 01-8588100).

A person may question the validity of any decision by the Board on a proposed road development by way of an application for judicial review under the Rules of the Superior Courts (and in particular Order 84 of the Rules of the Superior Courts contained in S.I. No. 15 of 1986 as amended) and in accordance with sections 50, 50A and 50B of the Planning and Development Act 2000 (as amended).

Practical information on the review mechanism can also be accessed under the heading: "Legal Notices - Judicial Review Notice" on An Bord Pleanála website www.pleanala.ie. This information is also available on the Citizens Information Service website www.citizensinformation.ie.

Date of erection of site notice: 07/04/2022

Signed:

Hila Sally

<u>Aidan Gallagher</u> Head of Bus Connects Dublin Infrastructure,

National Transport Authority

SCHEDULE (EXTRACT) PART I

Lands Being Permanently Acquired

Number on map deposited at NTA		y, Description and nation of land	Owners or Reputed Owners	Lessees or Reputed Lessees	Occupiers
1002(1).1h	Area (Ha): Area (m2): Description: County: Address:	0.03465 346.5 Zoned Dublin Development site at Junction of Malahide Road and R139, Malahide, Co. Dublin	Belmayne Contracts Ltd., Pembroke Hall, 29 Mount Street Upper, Dublin 2 Dublin City Council, Civic Offices, Wood Quay, Dublin 8, D08 RF3F	None	Electricity Supply Board, Two Gateway, East Wall Road, Dublin 3, D03 A995 Owner(s)

SCHEDULE (EXTRACT) PART II

Lands Being Temporarily Acquired

-		y, Description and nation of land	Owners or Reputed Owners	Lessees or Reputed Lessees	Occupiers	
1002(2).2h	Area (Ha): Area (m2): Description: County: Address:	0.02364 236.4 Zoned Dublin Development site at Junction of Malahide Road and R139, Malahide, Co. Dublin	Belmayne Contracts Ltd., Pembroke Hall, 29 Mount Street Upper, Dublin 2 Dublin City Council, Civic Offices, Wood Quay, Dublin 8, D08 RF3F	None	Electricity Supply Board, Two Gateway, East Wall Road, Dublin 3, D03 A995	



721146, 740923

LANDS BEING PERMANENTLY ACQUIRED*

* SCHEDULE PART I (Shaded in Grey)



LANDS BEING TEMPORARILY ACQUIRED**
**SCHEDULE PART II (Shaded in Grey)

1002(1).1h



Public rights of way to be extinguished listed in the SCHEDULE PART III (Section A)



Public rights of way to be restricted or otherwise interfered with listed in the SCHEDULE PART III (Section B)



Private rights to be acquired listed in the SCHEDULE PART IV (Section A)



Private rights to be restricted or otherwise interfered with listed in the SCHEDULE PART IV (Section B)



Lands to be Compulsorily Acquired Server Map

Private rights to be temporarily restricted or otherwise interfered with listed in the SCHEDULE PART IV (Section C)



National Transport Authority

Clongriffin to City Centre Core Bus Corridor Scheme Compulsory Purchase Order 2022 Land Acquisition Map

1	Rev.	Date	Description	Appr.	ľ	
	M01	08/03/22	ISSUED FOR PLANNING APPLICATION	CA	l l	Be
					П	
					П	
					Н	
					1 1	D
					1 1	D
J					1 1	A

File Name:	Drawing No.	Rev.
BCIDA-CPO-PDV_SP-0001_XX_00-DR-GG-0003	-	
Scale: 1:500 (A3)	0001-SM-0003	M01
Date: 08/03/22		
	BCIDA-CPO-PDV_SP-0001_XX_00-DR-GG-0003 Scale: 1:500 (A3)	BCIDA-CPO-PDV_SP-0001_XX_00-DR-GG-0003 Scale: 1:500 (A3) 0001-SM-0003







CLONGRIFFIN TO CITY CENTRE CORE BUS CORRIDOR SCHEME COMPULSORY PURCHASE ORDER 2022 SITE NOTICE

NOTICE IS HEREBY GIVEN THAT THE NATIONAL TRANSPORT AUTHORITY HAS MADE:

CLONGRIFFIN TO CITY CENTRE CORE BUS CORRIDOR SCHEME COMPULSORY PURCHASE ORDER 2022

WHICH IS BEING SUBMITTED TO AN BORD PLEANÁLA FOR CONFIRMATION

IF CONFIRMED, THIS ORDER WILL AUTHORISE THE NATIONAL TRANSPORT AUTHORITY TO ACQUIRE COMPULSORILY THE FOLLOWING LAND AS DESCRIBED IN PART I AND PART II OF THE SCHEDULE (EXTRACT BELOW) FOR THE PURPOSES OF CONSTRUCTION OF THE CLONGRIFFIN TO CITY CENTRE CORE BUS CORRIDOR SCHEME FOR THE PURPOSES OF FACILITATING PUBLIC TRANSPORT, AND TOGETHER WITH ALL ANCILLARY AND CONSEQUENTIAL WORKS ASSOCIATED THEREWITH.

A copy of the order and of the maps referred to in it may be seen at:

National Transport Authority
Dún Scéine
Harcourt Lane
Dublin 2
D02 WT20

An Bord Pleanála, 64 Marlborough Street, Dublin 1, D01 V902

on working days between the hours of 9:15am and 5:30pm from Thursday 07th of April 2022 to Thursday 02nd June 2022.

A copy of the order and of the maps referred to in it are also available on the National Transport Authority website for the Clongriffin to City Centre Core Bus Corridor Scheme at: www.clongriffinscheme.ie

Any objection to the order should be made in writing to An Bord Pleanála (Strategic Infrastructure Division), 64 Marlborough Street, Dublin 1, D01 V902, so as to reach the said Board before 5.30pm on the 02nd day of June 2022.

Additional information in relation to the Clongriffin to City Centre Core Bus Corridor Scheme including a copy of the Environmental Impact Assessment Report (EIAR) and the Natura Impact Statement (NIS) are also available at the above location for inspection and/or purchase (in the case of the EIAR/NIS) and for inspection and downloading on the above mentioned website. Submissions/observations may be made in writing to An Bord Pleanála in relation to (i) the likely effects on the environment of the proposed road development, if carried out, (ii) the implications of the proposed road development, if carried out, for proper planning and sustainable development in the area in which it is proposed to situate the proposed road development, and (iii) the likely significant effects of the proposed road development on a European site between **Thursday 07**th **April** and **Thursday 02**nd **June 2022.** Any submissions/observations must be accompanied by a fee of €0 (except for certain prescribed bodies) and must be received by the Board not later than 5.30 p.m. on the 2nd June 2022.

Such submissions/observations must also include the following information:

- The name of the person making the submission or observation, the name of the person acting on his or her behalf, if any, and the address to which any correspondence relating the application should be sent,
- The subject matter of the submission or observation, and

• The reasons, consideration and arguments on which the submission or observation is based in full (Article 217 of the Planning and Development Regulations 2001, as amended, refers)

Submissions/observations can also be made on the An Bord Pleanála website at the following address: https://online.pleanala.ie/en-ie/sid/observation. Any enquiries relating to the application process should be directed to the Strategic Infrastructure Development Section of An Bord Pleanála (Tel. 01-8588100).

A person may question the validity of any decision by the Board on a proposed road development by way of an application for judicial review under the Rules of the Superior Courts (and in particular Order 84 of the Rules of the Superior Courts contained in S.I. No. 15 of 1986 as amended) and in accordance with sections 50, 50A and 50B of the Planning and Development Act 2000 (as amended).

Practical information on the review mechanism can also be accessed under the heading: "Legal Notices - Judicial Review Notice" on An Bord Pleanála website www.pleanala.ie. This information is also available on the Citizens Information Service website www.citizensinformation.ie.

Date of erection of site notice: 07/04/2022

Signed: $(\Delta \cdot)$

Aidan Gallagher

Head of Bus Connects Dublin Infrastructure,

National Transport Authority

SCHEDULE (EXTRACT) PART I

Lands Being Permanently Acquired

Number on map deposited at NTA		y, Description and nation of land	Owners or Reputed Owners	Lessees or Reputed Lessees	Occupiers
1002(1).1h	Area (Ha): Area (m2): Description: County: Address:	0.03465 346.5 Zoned Dublin Development site at Junction of Malahide Road and R139, Malahide, Co. Dublin	Belmayne Contracts Ltd., Pembroke Hall, 29 Mount Street Upper, Dublin 2 Dublin City Council, Civic Offices, Wood Quay, Dublin 8, D08 RF3F	None	Electricity Supply Board, Two Gateway, East Wall Road, Dublin 3, D03 A995 Owner(s)

SCHEDULE (EXTRACT) PART II

Lands Being Temporarily Acquired

Number on map deposited at NTA	Quantity, Description and situation of land		Owners or Reputed Owners	Lessees or Reputed Lessees	Occupiers
1002(2).2h	Area (Ha): Area (m2): Description: County: Address:	0.02364 236.4 Zoned Dublin Development site at Junction of Malahide Road and R139, Malahide, Co. Dublin	Belmayne Contracts Ltd., Pembroke Hall, 29 Mount Street Upper, Dublin 2 Dublin City Council, Civic Offices, Wood Quay, Dublin 8, D08 RF3F	None	Electricity Supply Board, Two Gateway, East Wall Road, Dublin 3, D03 A995



721146, 740923

LANDS BEING PERMANENTLY ACQUIRED* * SCHEDULE PART I (Shaded in Grey)



LANDS BEING TEMPORARILY ACQUIRED** **SCHEDULE PART II (Shaded in Grey)

1002(1).1h









otherwise interfered with listed in the SCHEDULE PART IV (Section B)



National Transport Authority

Clongriffin to City Centre Core Bus Corridor Scheme Compulsory Purchase Order 2022 Land Acquisition Map

1	Rev.	Date	Description	Appr.	ľ	
	M01	08/03/22	ISSUED FOR PLANNING APPLICATION	CA	l l	Be
					П	
					П	
					Н	
					1 1	D
					1 1	D
J					1 1	A

File Name:	Drawing No.	Rev.
BCIDA-CPO-PDV_SP-0001_XX_00-DR-GG-0003	, and the second	
Scale: 1:500 (A3)	0001-SM-0003	M01
Date: 08/03/22		
	BCIDA-CPO-PDV_SP-0001_XX_00-DR-GG-0003 Scale: 1:500 (A3)	BCIDA-CPO-PDV_SP-0001_XX_00-DR-GG-0003 Scale: 1:500 (A3) 0001-SM-0003

Lands to be Compulsorily Acquired Server Map







CLONGRIFFIN TO CITY CENTRE CORE BUS CORRIDOR SCHEME COMPULSORY PURCHASE ORDER 2022 SITE NOTICE

NOTICE IS HEREBY GIVEN THAT THE NATIONAL TRANSPORT AUTHORITY HAS MADE:

CLONGRIFFIN TO CITY CENTRE CORE BUS CORRIDOR SCHEME COMPULSORY PURCHASE ORDER 2022

WHICH IS BEING SUBMITTED TO AN BORD PLEANÁLA FOR CONFIRMATION

IF CONFIRMED, THIS ORDER WILL AUTHORISE THE NATIONAL TRANSPORT AUTHORITY TO ACQUIRE COMPULSORILY THE FOLLOWING LAND AS DESCRIBED IN PART I AND PART II OF THE SCHEDULE (SEE ACCOMPANYING EXTRACT) FOR THE PURPOSES OF CONSTRUCTION OF THE CLONGRIFFIN TO CITY CENTRE CORE BUS CORRIDOR SCHEME FOR THE PURPOSES OF FACILITATING PUBLIC TRANSPORT, AND TOGETHER WITH ALL ANCILLARY AND CONSEQUENTIAL WORKS ASSOCIATED THEREWITH.

A copy of the order and of the maps referred to in it may be seen at:

National Transport Authority
Dún Scéine
Harcourt Lane
Dublin 2
D02 WT20

An Bord Pleanála, 64 Marlborough Street, Dublin 1, D01 V902

on working days between the hours of 9:15am and 5:30pm from Thursday 07th of April 2022 to Thursday 02nd June 2022.

A copy of the order and of the maps referred to in it are also available on the National Transport Authority website for the Clongriffin to City Centre Core Bus Corridor Scheme at: www.clongriffinscheme.ie

Any objection to the order should be made in writing to An Bord Pleanála (Strategic Infrastructure Division), 64 Marlborough Street, Dublin 1, D01 V902, so as to reach the said Board before 5.30pm on the 02nd day of June 2022.

Additional information in relation to the Clongriffin to City Centre Core Bus Corridor Scheme including a copy of the Environmental Impact Assessment Report (EIAR) and the Natura Impact Statement (NIS) are also available at the above location for inspection and/or purchase (in the case of the EIAR/NIS) and for inspection and downloading on the above mentioned website. Submissions/observations may be made in writing to An Bord Pleanála in relation to (i) the likely effects on the environment of the proposed road development, if carried out, (ii) the implications of the proposed road development, if carried out, for proper planning and sustainable development in the area in which it is proposed to situate the proposed road development, and (iii) the likely significant effects of the proposed road development on a European site between **Thursday 07**th **April** and **Thursday 02**nd **June 2022.** Any submissions/observations must be accompanied by a fee of €0 (except for certain prescribed bodies) and must be received by the Board not later than 5.30 p.m. on the 2nd June 2022.

Such submissions/observations must also include the following information:

- The name of the person making the submission or observation, the name of the person acting on his or her behalf, if any, and the address to which any correspondence relating the application should be sent,
- The subject matter of the submission or observation, and

• The reasons, consideration and arguments on which the submission or observation is based in full (Article 217 of the Planning and Development Regulations 2001, as amended, refers)

Submissions/observations can also be made on the An Bord Pleanála website at the following address: https://online.pleanala.ie/en-ie/sid/observation. Any enquiries relating to the application process should be directed to the Strategic Infrastructure Development Section of An Bord Pleanála (Tel. 01-8588100).

A person may question the validity of any decision by the Board on a proposed road development by way of an application for judicial review under the Rules of the Superior Courts (and in particular Order 84 of the Rules of the Superior Courts contained in S.I. No. 15 of 1986 as amended) and in accordance with sections 50, 50A and 50B of the Planning and Development Act 2000 (as amended).

Practical information on the review mechanism can also be accessed under the heading: "Legal Notices - Judicial Review Notice" on An Bord Pleanála website www.pleanala.ie. This information is also available on the Citizens Information Service website www.citizensinformation.ie.

Signed: Date of erection of site notice: 07/04/2022

Aidan Gallagher

Head of Bus Connects Dublin Infrastructure,

National Transport Authority

SCHEDULE (EXTRACT) PART I

Lands Being Permanently Acquired

Number on map deposited at	Quantity, Description and situation of land		Owners or Reputed Owners	Lessees or Reputed Lessees	Occupiers
NTA					
1000(1).1h	Area (Ha): Area (m2): Description: County: Address:	0.00002 0.2 Zoned Dublin Vacant Site, Malahide Road, Dubin 17	Dublin City Council, Civic Offices, Wood Quay, Dublin 8, D08 RF3F	None	Owner(s)
1000(2).1h	Area (Ha): Area (m2): Description: County: Address:	0.01850 185.0 Zoned Dublin Vacant Site, Malahide Road, Dubin 17	Dublin City Council, Civic Offices, Wood Quay, Dublin 8, D08 RF3F	None	Owner(s)

SCHEDULE (EXTRACT) PART II

Lands Being Temporarily Acquired

Number on map deposited at NTA	Quantity, Description and situation of land		Owners or Reputed Owners	Lessees or Reputed Lessees	Occupiers	
1000(3).2h	Area (Ha): Area (m2): Description: County: Address:	0.00060 6.0 Zoned Dublin Vacant Site, Malahide Road, Dubin 17	Dublin City Council, Civic Offices, Wood Quay, Dublin 8, D08 RF3F	None	Owner(s)	
1000(4).2h	Area (Ha): Area (m2): Description: County: Address:	0.01563 156.3 Zoned Dublin Vacant Site, Malahide Road, Dubin 17	Dublin City Council, Civic Offices, Wood Quay, Dublin 8, D08 RF3F	None	Owner(s)	

OSI Mapping has been adjusted in accordance with survey evidence. © Ordnance Survey Ireland/ Government of Ireland. All rights reserved. Licence Number 2022/OSi_NMA_180 National Transport Authority 720956, 740595 Malahide Road Malahide Road 1000(4).2h O.S. Ref: 3133-02 1-222 721039, 740805 *I Square* Legend: Private rights to be temporarily restricted or otherwise interfered with listed in the SCHEDULE PART IV (Section C) Public rights of way to be extinguished listed in the SCHEDULE PART III (Section A) Public rights of way to be restricted or otherwise interfered with listed in the SCHEDULE PART III (Section B) Private rights to be restricted or Private rights to be acquired listed in the SCHEDULE PART IV (Section A) LANDS BEING TEMPORARILY ACQUIRED** otherwise interfered with listed in the SCHEDULE PART IV (Section B) LANDS BEING PERMANENTLY ACQUIRED* **SCHEDULE PART II (Shaded in Grey) * SCHEDULE PART I (Shaded in Grey) 1001(2).2d 1001(1).1d Lands to be Compulsorily Acquired Server Map Rev. Date Description M01 08/03/22 ISSUED FOR PLANNING APPLICATION **Clongriffin to City Centre Core Bus Corridor Scheme National Transport Authority**
 Designed: ME
 File Name:

 Drawn:
 JH

 BCIDA-CPO-PDV_SP-0001_XX_00-DR-GG-0001
 Compulsory Purchase Order 2022 Údarás Náisiúnta Iompair 1:500 (A3) 08/03/22 National Transport Authority Land Acquisition Map







CLONGRIFFIN TO CITY CENTRE CORE BUS CORRIDOR SCHEME COMPULSORY PURCHASE ORDER 2022 SITE NOTICE

NOTICE IS HEREBY GIVEN THAT THE NATIONAL TRANSPORT AUTHORITY HAS MADE:

CLONGRIFFIN TO CITY CENTRE CORE BUS CORRIDOR SCHEME COMPULSORY PURCHASE ORDER 2022

WHICH IS BEING SUBMITTED TO AN BORD PLEANÁLA FOR CONFIRMATION

IF CONFIRMED, THE ORDER WILL AUTHORISE THE NTA TO ACQUIRE COMPULSORILY THE LAND AND/OR RIGHTS DESCRIBED IN PART I, PART II AND PART IV (SECTION A) AND ALSO TO TEMPORARILY RESTRICT OR OTHERWISE INTERFERE WITH THE PRIVATE RIGHTS DESCRIBED IN PART IV (SECTION C) OF THE SCHEDULE (SEE ACCOMPANYING EXTRACTS) FOR THE PURPOSES OF CONSTRUCTION OF THE CLONGRIFFIN TO CITY CENTRE CORE BUS CORRIDOR SCHEME FOR THE PURPOSES OF FACILITATING PUBLIC TRANSPORT, AND TOGETHER WITH ALL ANCILLARY AND CONSEQUENTIAL WORKS ASSOCIATED THEREWITH.

A copy of the order and of the maps referred to in it may be seen at:

National Transport Authority
Dún Scéine
Harcourt Lane
Dublin 2
D02 WT20

An Bord Pleanála, 64 Marlborough Street, Dublin 1, D01 V902

on working days between the hours of 9:15am and 5:30pm from Thursday 07th of April 2022 to Thursday 02nd June 2022

A copy of the order and of the maps referred to in it are also available on the National Transport Authority website for the Clongriffin to City Centre Core Bus Corridor Scheme at: www.clongriffinscheme.ie

Any objection to the order should be made in writing to An Bord Pleanála (Strategic Infrastructure Division), 64 Marlborough Street, Dublin 1, D01 V902, so as to reach the said Board before 5.30pm on the 02nd day of June 2022.

Additional information in relation to the Clongriffin to City Centre Core Bus Corridor Scheme including a copy of the Environmental Impact Assessment Report (EIAR) and the Natura Impact Statement (NIS) are also available at the above location for inspection and/or purchase (in the case of the EIAR/NIS) and for inspection and downloading on the above mentioned website. Submissions/observations may be made in writing to An Bord Pleanála in relation to (i) the likely effects on the environment of the proposed road development, if carried out, (ii) the implications of the proposed road development, if carried out, for proper planning and sustainable development in the area in which it is proposed to situate the proposed road development, and (iii) the likely significant effects of the proposed road development on a European site between **Thursday 07**th **April** and **Thursday 02**nd **June 2022.** Any submissions/observations must be accompanied by a fee of €50 (except for certain prescribed bodies) and must be received by the Board not later than 5.30 p.m. on the 2nd June 2022. Such submissions/observations must also include the following information:

- The name of the person making the submission or observation, the name of the person acting on his or her behalf, if any, and the address to which any correspondence relating the application should be sent,
- The subject matter of the submission or observation, and
- The reasons, consideration and arguments on which the submission or observation is based in full (Article 217 of the Planning and Development Regulations 2001, as amended, refers)

Submissions/observations can also be made on the An Bord Pleanála website at the following address: https://online.pleanala.ie/en-ie/sid/observation. Any enquiries relating to the application process should be directed to the Strategic Infrastructure Development Section of An Bord Pleanála (Tel. 01-8588100).

A person may question the validity of any decision by the Board on a proposed road development by way of an application for judicial review under the Rules of the Superior Courts (and in particular Order 84 of the Rules of the Superior Courts contained in S.I. No. 15 of 1986 as amended) and in accordance with sections 50, 50A and 50B of the Planning and Development Act 2000 (as amended).

Practical information on the review mechanism can also be accessed under the heading: "Legal Notices - Judicial Review Notice" on An Bord Pleanála website www.pleanala.ie. This information is also available on the Citizens Information Service website www.citizensinformation.ie.

Signed:

Date of erection of site notice: 07/04/2022

Aidan Gallagher

Head of Bus Connects Dublin Infrastructure, National Transport Authority

SCHEDULE (EXTRACT) PART I Lands Being Permanently Acquired

Number on map deposited at NTA	,	y, Description and nation of land	Owners or Reputed Owners	Lessees or Reputed Lessees	Occupiers
1000(5).1h	Area (Ha): Area (m2): Description: County: Address:	0.00236 23.6 Zoned Dublin Vacant Site, Malahide Road, Dublin 17	Dublin City Council, Civic Offices, Wood Quay, Dublin 8, D08 RF3F	None	Owner(s)

SCHEDULE (EXTRACT) PART II Lands Being Temporarily Acquired

Number on map deposited at NTA	,	y, Description and action of land	Owners or Reputed Owners	Lessees or Reputed Lessees	Occupiers
1000(7).2h	Area (Ha): Area (m2): Description: County: Address:	0.00363 36.3 Zoned Dublin Vacant Site, Malahide Road, Dublin 17	Dublin City Council, Civic Offices, Wood Quay, Dublin 8, D08 RF3F	None	Owner(s)

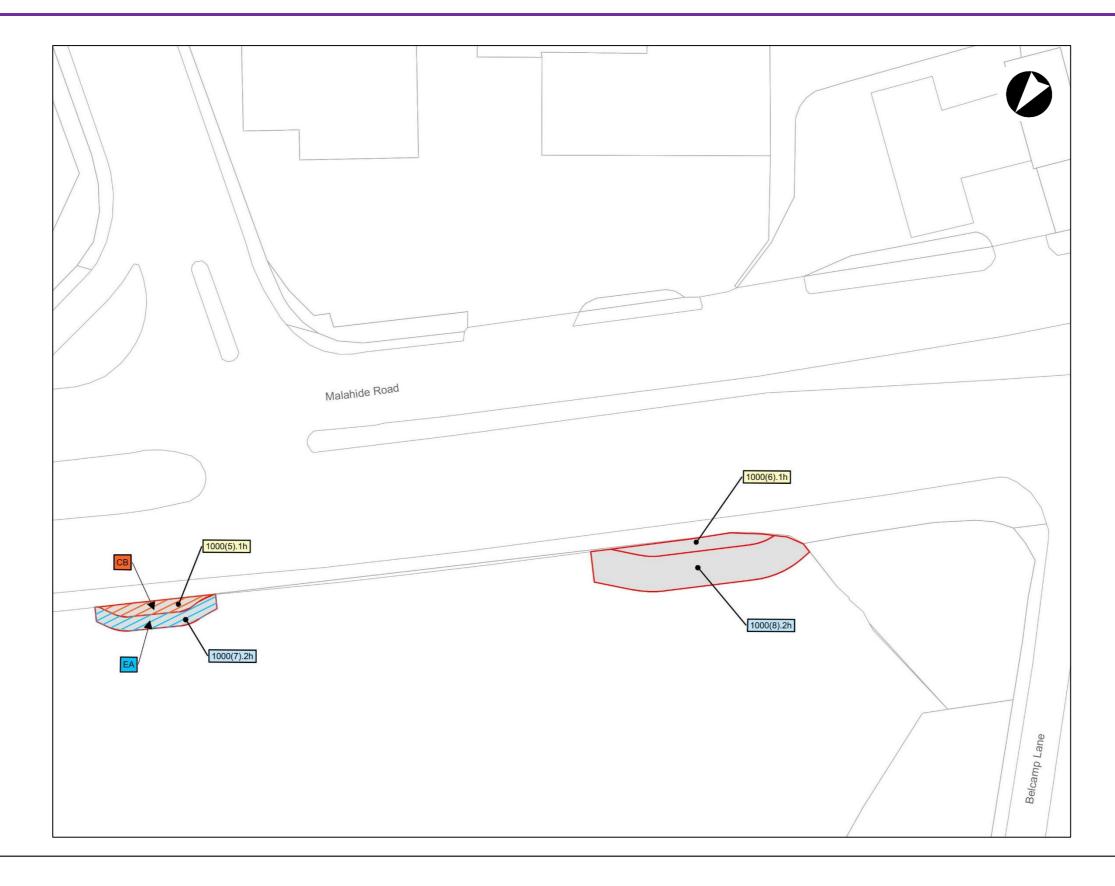
SCHEDULE (EXTRACT) PART IV (SECTION A) Description of private rights to be acquired

Referen Numb		Owners or reputed owners of the Right to be Acquired
СВ	All private rights within the area shaded orange and labelled 'CB' on the Deposit Map reference 0001-DM-0002 associated with plot reference 1000(5).1h as described in Part I of the Schedule.	Tesco Ireland Limited Gresham House Marine Road Dun Laoghaire Co. Dublin

SCHEDULE (EXTRACT) PART IV (SECTION C) Description of private rights to be temporarily

interrupted

IIIIII upicu		
Reference Number	Description	Owners or reputed owners of the Right to be Acquired
		Tesco Ireland Limited
	All private rights within the area shaded blue and labelled 'EA' on the deposit	Gresham House
EA	Map reference 0001-DM-0002 associated with plot reference 1000(7).2h as	Marine Road
	described in Part II of the Schedule.	Dun Laoghaire
		Co. Dublin







LANDS BEING PERMANENTLY ACQUIRED* * SCHEDULE PART I (Shaded in Grey)



LANDS BEING TEMPORARILY ACQUIRED**
**SCHEDULE PART II (Shaded in Grey)



Public rights of way to be extinguished listed in the SCHEDULE PART III (Section A)



BA1 BA1 Public rights of way to be restricted or otherwise interfered with listed in the BA2 BA2 BA2 BA2 BA2 BA2 BA2 BA2 BA2 SCHEDULE PART III (Section B)



Private rights to be acquired listed in the SCHEDULE PART IV (Section A)



Private rights to be temporarily restricted or otherwise interfered with listed in the SCHEDULE PART IV (Section C)



National Transport Authority

Clongriffin to City Centre Core Bus Corridor Scheme Compulsory Purchase Order 2022

Sheet 2 of 11 Land Acquisition Map

Rev.	Date	Description	Appr.	
M01	08/03/22	ISSUED FOR PLANNING APPLICATION	CA	
	\vdash			De
-	\vdash			Dr
	\vdash			Ch

Lands to be Co	ompulsorily Acquired
De	posit Map

Sheet 2 of 11

	Designed: ME	File Name:	Drawing No.	Rev.
	Drawn: JH	BCIDA-CPO-PDV_SI-0001_XX_00-DR-GG-0002	0004 814 0000	
٦	Checked: MB	Scale: 1:500 (A1)	0001-DM-0002	M01
7	Approved: CA	Date: 08/03/22	1	







CLONGRIFFIN TO CITY CENTRE CORE BUS CORRIDOR SCHEME COMPULSORY PURCHASE ORDER 2022 SITE NOTICE

NOTICE IS HEREBY GIVEN THAT THE NATIONAL TRANSPORT AUTHORITY HAS MADE:

CLONGRIFFIN TO CITY CENTRE CORE BUS CORRIDOR SCHEME COMPULSORY PURCHASE ORDER 2022

WHICH IS BEING SUBMITTED TO AN BORD PLEANÁLA FOR CONFIRMATION

IF CONFIRMED, THIS ORDER WILL AUTHORISE THE NATIONAL TRANSPORT AUTHORITY TO ACQUIRE COMPULSORILY THE FOLLOWING LAND AS DESCRIBED IN PART I AND PART II OF THE SCHEDULE (SEE ACCOMPANYING EXTRACT) FOR THE PURPOSES OF CONSTRUCTION OF THE CLONGRIFFIN TO CITY CENTRE CORE BUS CORRIDOR SCHEME FOR THE PURPOSES OF FACILITATING PUBLIC TRANSPORT, AND TOGETHER WITH ALL ANCILLARY AND CONSEQUENTIAL WORKS ASSOCIATED THEREWITH.

A copy of the order and of the maps referred to in it may be seen at:

National Transport Authority
Dún Scéine
Harcourt Lane
Dublin 2
D02 WT20

An Bord Pleanála, 64 Marlborough Street, Dublin 1, D01 V902

on working days between the hours of 9:15am and 5:30pm from Thursday 07th of April 2022 to Thursday 02nd June 2022.

A copy of the order and of the maps referred to in it are also available on the National Transport Authority website for the Clongriffin to City Centre Core Bus Corridor Scheme at: www.clongriffinscheme.ie

Any objection to the order should be made in writing to An Bord Pleanála (Strategic Infrastructure Division), 64 Marlborough Street, Dublin 1, D01 V902, so as to reach the said Board before 5.30pm on the 02nd day of June 2022.

Additional information in relation to the Clongriffin to City Centre Core Bus Corridor Scheme including a copy of the Environmental Impact Assessment Report (EIAR) and the Natura Impact Statement (NIS) are also available at the above location for inspection and/or purchase (in the case of the EIAR/NIS) and for inspection and downloading on the above mentioned website. Submissions/observations may be made in writing to An Bord Pleanála in relation to (i) the likely effects on the environment of the proposed road development, if carried out, (ii) the implications of the proposed road development, if carried out, for proper planning and sustainable development in the area in which it is proposed to situate the proposed road development, and (iii) the likely significant effects of the proposed road development on a European site between **Thursday 07**th **April** and **Thursday 02**nd **June 2022.** Any submissions/observations must be accompanied by a fee of €0 (except for certain prescribed bodies) and must be received by the Board not later than 5.30 p.m. on the 2nd June 2022.

Such submissions/observations must also include the following information:

- The name of the person making the submission or observation, the name of the person acting on his or her behalf, if any, and the address to which any correspondence relating the application should be sent,
- The subject matter of the submission or observation, and

• The reasons, consideration and arguments on which the submission or observation is based in full (Article 217 of the Planning and Development Regulations 2001, as amended, refers)

Submissions/observations can also be made on the An Bord Pleanála website at the following address: https://online.pleanala.ie/en-ie/sid/observation. Any enquiries relating to the application process should be directed to the Strategic Infrastructure Development Section of An Bord Pleanála (Tel. 01-8588100).

A person may question the validity of any decision by the Board on a proposed road development by way of an application for judicial review under the Rules of the Superior Courts (and in particular Order 84 of the Rules of the Superior Courts contained in S.I. No. 15 of 1986 as amended) and in accordance with sections 50, 50A and 50B of the Planning and Development Act 2000 (as amended).

Practical information on the review mechanism can also be accessed under the heading: "Legal Notices - Judicial Review Notice" on An Bord Pleanála website www.pleanala.ie. This information is also available on the Citizens Information Service website www.citizensinformation.ie.

Signed:

I day

Date of erection of site notice: 07/04/2022

Aidan Gallagher

Head of Bus Connects Dublin Infrastructure,

National Transport Authority

SCHEDULE (EXTRACT) PART I

Lands Being Permanently Acquired

Number on map deposited at NTA		y, Description and nation of land	Owners or Reputed Owners	Lessees or Reputed Lessees	Occupiers
1000(6).1h	Area (Ha): Area (m2): Description: County: Address:	0.00354 35.4 Zoned Dublin Vacant Site, Malahide Road, Dublin 17	Dublin City Council, Civic Offices, Wood Quay, Dublin 8, D08 RF3F	None	Owner(s)

SCHEDULE (EXTRACT) PART II

Lands Being Temporarily Acquired

Number on map deposited at NTA		y, Description and nation of land	Owners or Reputed Owners	Lessees or Reputed Lessees	Occupiers
1000(8).2h	Area (Ha): Area (m2): Description: County: Address:	0.01475 147.5 Zoned Dublin Vacant Site, Malahide Road, Dublin 17	Dublin City Council, Civic Offices, Wood Quay, Dublin 8, D08 RF3F	None	Owner(s)



720871, 740620

LANDS BEING PERMANENTLY ACQUIRED*

* SCHEDULE PART I (Shaded in Grey)



LANDS BEING TEMPORARILY ACQUIRED**

**SCHEDULE PART II (Shaded in Grey)

1000(5).1h

1000(7).2h



Public rights of way to be extinguished listed in the SCHEDULE PART III (Section A)



Public rights of way to be restricted or otherwise interfered with listed in the SCHEDULE PART III (Section B)



Private rights to be acquired listed in the SCHEDULE PART IV (Section A)



Private rights to be restricted or otherwise interfered with listed in the SCHEDULE PART IV (Section B)



Private rights to be temporarily restricted or otherwise interfered with listed in the SCHEDULE PART IV (Section C)



National Transport Authority

Clongriffin to City Centre Core Bus Corridor Scheme Compulsory Purchase Order 2022 Land Acquisition Map

) (i	Rev.	Date	Description	Appr.
ΙĽ	M01	08/03/22	ISSUED FOR PLANNING APPLICATION	CA
ΙL				
I⊦				
lト				
lト				
l ⊢				
Iŀ				
, ,				/

 Lands to be Compulsorily Acquired Server Map

 Designed: ME Drawn: JH BCIDA-CPO-PDV_SP-0001_XX_00-DR-GG-0004
 Drawing No.

 Checked: MB Scale: 1:500 (A3)
 0001-SM-0004

 Approved: CA Date: 08/03/22
 Date: 08/03/22







CLONGRIFFIN TO CITY CENTRE CORE BUS CORRIDOR SCHEME COMPULSORY PURCHASE ORDER 2022 SITE NOTICE

NOTICE IS HEREBY GIVEN THAT THE NATIONAL TRANSPORT AUTHORITY HAS MADE:

CLONGRIFFIN TO CITY CENTRE CORE BUS CORRIDOR SCHEME COMPULSORY PURCHASE ORDER 2022

WHICH IS BEING SUBMITTED TO AN BORD PLEANÁLA FOR CONFIRMATION

IF CONFIRMED, THIS ORDER WILL AUTHORISE THE NATIONAL TRANSPORT AUTHORITY TO ACQUIRE COMPULSORILY THE FOLLOWING LAND AS DESCRIBED IN PART I AND PART II OF THE SCHEDULE (SEE ACCOMPANYING EXTRACT) FOR THE PURPOSES OF CONSTRUCTION OF THE CLONGRIFFIN TO CITY CENTRE CORE BUS CORRIDOR SCHEME FOR THE PURPOSES OF FACILITATING PUBLIC TRANSPORT, AND TOGETHER WITH ALL ANCILLARY AND CONSEQUENTIAL WORKS ASSOCIATED THEREWITH.

A copy of the order and of the maps referred to in it may be seen at:

National Transport Authority
Dún Scéine
Harcourt Lane
Dublin 2
D02 WT20

An Bord Pleanála, 64 Marlborough Street, Dublin 1, D01 V902

on working days between the hours of 9:15am and 5:30pm from Thursday 07th of April 2022 to Thursday 02nd June 2022.

A copy of the order and of the maps referred to in it are also available on the National Transport Authority website for the Clongriffin to City Centre Core Bus Corridor Scheme at: www.clongriffinscheme.ie

Any objection to the order should be made in writing to An Bord Pleanála (Strategic Infrastructure Division), 64 Marlborough Street, Dublin 1, D01 V902, so as to reach the said Board before 5.30pm on the 02nd day of June 2022.

Additional information in relation to the Clongriffin to City Centre Core Bus Corridor Scheme including a copy of the Environmental Impact Assessment Report (EIAR) and the Natura Impact Statement (NIS) are also available at the above location for inspection and/or purchase (in the case of the EIAR/NIS) and for inspection and downloading on the above mentioned website. Submissions/observations may be made in writing to An Bord Pleanála in relation to (i) the likely effects on the environment of the proposed road development, if carried out, (ii) the implications of the proposed road development, if carried out, for proper planning and sustainable development in the area in which it is proposed to situate the proposed road development, and (iii) the likely significant effects of the proposed road development on a European site between **Thursday 07**th **April** and **Thursday 02**nd **June 2022.** Any submissions/observations must be accompanied by a fee of €0 (except for certain prescribed bodies) and must be received by the Board not later than 5.30 p.m. on the 2nd June 2022.

Such submissions/observations must also include the following information:

- The name of the person making the submission or observation, the name of the person acting on his or her behalf, if any, and the address to which any correspondence relating the application should be sent,
- The subject matter of the submission or observation, and

• The reasons, consideration and arguments on which the submission or observation is based in full (Article 217 of the Planning and Development Regulations 2001, as amended, refers)

Submissions/observations can also be made on the An Bord Pleanála website at the following address: https://online.pleanala.ie/en-ie/sid/observation. Any enquiries relating to the application process should be directed to the Strategic Infrastructure Development Section of An Bord Pleanála (Tel. 01-8588100).

A person may question the validity of any decision by the Board on a proposed road development by way of an application for judicial review under the Rules of the Superior Courts (and in particular Order 84 of the Rules of the Superior Courts contained in S.I. No. 15 of 1986 as amended) and in accordance with sections 50, 50A and 50B of the Planning and Development Act 2000 (as amended).

Practical information on the review mechanism can also be accessed under the heading: "Legal Notices - Judicial Review Notice" on An Bord Pleanála website www.pleanala.ie. This information is also available on the Citizens Information Service website www.citizensinformation.ie.

Signed:

1 lansanger

Date of erection of site notice: 07/04/2022

Aidan Gallagher

Head of Bus Connects Dublin Infrastructure,

National Transport Authority

SCHEDULE (EXTRACT) PART I

Lands Being Permanently Acquired

Number on map deposited at		y, Description and nation of land	Owners or Reputed Owners	Lessees or Reputed	Occupiers
NTA				Lessees	
1004(1).1f	Area (Ha): Area (m2): Description: County: Address:	0.06863 686.3 Recreational Dublin Land between Malahide Road and Buttercup Estate, Darndale, Dublin 17	Dublin City Council, Civic Offices, Wood Quay, Dublin 8, D08 RF3F Fingal County Council, County Hall, Main Street, Swords, Co. Dublin, K67 X8Y2	None	Eircom Ltd., Eir Network Management Centre, 2022 Bianconi Avenue, Citywest Business Campus, Dublin 24, D24HX03 Owner(s)

SCHEDULE (EXTRACT) PART II

Lands Being Temporarily Acquired

Number on map deposited at NTA		y, Description and lation of land	Owners or Reputed Owners	Lessees or Reputed Lessees	Occupiers
1004(1).1f	Area (Ha): Area (m2): Description: County: Address:	0.77003 7700.3 Recreational Dublin Land between Malahide Road and Buttercup Estate, Darndale, Dublin 17	Dublin City Council, Civic Offices, Wood Quay, Dublin 8, D08 RF3F Fingal County Council, County Hall, Main Street, Swords, Co. Dublin, K67 X8Y2	None	Eircom Ltd., Eir Network Management Centre, 2022 Bianconi Avenue, Citywest Business Campus, Dublin 24, D24HX03 Owner(s)



720759, 740539

LANDS BEING PERMANENTLY ACQUIRED* * SCHEDULE PART I (Shaded in Grey)



Kilkee House

LANDS BEING TEMPORARILY ACQUIRED** **SCHEDULE PART II (Shaded in Grey)

Snowdrop Walk

/138)



Public rights of way to be extinguished listed in the SCHEDULE PART III (Section A)

255

Public rights of way to be restricted or otherwise interfered with listed in the SCHEDULE PART III (Section B)



217

Private rights to be acquired listed in the SCHEDULE PART IV (Section A)

(219`



Private rights to be restricted or otherwise interfered with listed in the SCHEDULE PART IV (Section B)



Private rights to be temporarily restricted or otherwise interfered with listed in the SCHEDULE PART IV (Section C)

128



Malahide Road

National Transport Authority

Clongriffin to City Centre Core Bus Corridor Scheme Compulsory Purchase Order 2022 Land Acquisition Map

Rev.	Date	Description	Appr.
M01	08/03/22	ISSUED FOR PLANNING APPLICATION	CA
			

Lands to be Compulsorily Acquired Server Map 0001-SM-0011 1:1000 (A3) 08/03/22







CLONGRIFFIN TO CITY CENTRE CORE BUS CORRIDOR SCHEME COMPULSORY PURCHASE ORDER 2022 SITE NOTICE

NOTICE IS HEREBY GIVEN THAT THE NATIONAL TRANSPORT AUTHORITY HAS MADE:

CLONGRIFFIN TO CITY CENTRE CORE BUS CORRIDOR SCHEME COMPULSORY PURCHASE ORDER 2022

WHICH IS BEING SUBMITTED TO AN BORD PLEANÁLA FOR CONFIRMATION

IF CONFIRMED, THIS ORDER WILL AUTHORISE THE NATIONAL TRANSPORT AUTHORITY TO ACQUIRE COMPULSORILY THE FOLLOWING LAND AS DESCRIBED IN PART I AND PART II OF THE SCHEDULE (SEE ACCOMPANYING EXTRACT) FOR THE PURPOSES OF CONSTRUCTION OF THE CLONGRIFFIN TO CITY CENTRE CORE BUS CORRIDOR SCHEME FOR THE PURPOSES OF FACILITATING PUBLIC TRANSPORT, AND TOGETHER WITH ALL ANCILLARY AND CONSEQUENTIAL WORKS ASSOCIATED THEREWITH.

A copy of the order and of the maps referred to in it may be seen at:

National Transport Authority
Dún Scéine
Harcourt Lane
Dublin 2
D02 WT20

An Bord Pleanála, 64 Marlborough Street, Dublin 1, D01 V902

on working days between the hours of 9:15am and 5:30pm from Thursday 07th of April 2022 to Thursday 02nd June 2022.

A copy of the order and of the maps referred to in it are also available on the National Transport Authority website for the Clongriffin to City Centre Core Bus Corridor Scheme at: www.clongriffinscheme.ie

Any objection to the order should be made in writing to An Bord Pleanála (Strategic Infrastructure Division), 64 Marlborough Street, Dublin 1, D01 V902, so as to reach the said Board before 5.30pm on the 02nd day of June 2022.

Additional information in relation to the Clongriffin to City Centre Core Bus Corridor Scheme including a copy of the Environmental Impact Assessment Report (EIAR) and the Natura Impact Statement (NIS) are also available at the above location for inspection and/or purchase (in the case of the EIAR/NIS) and for inspection and downloading on the above mentioned website. Submissions/observations may be made in writing to An Bord Pleanála in relation to (i) the likely effects on the environment of the proposed road development, if carried out, (ii) the implications of the proposed road development, if carried out, for proper planning and sustainable development in the area in which it is proposed to situate the proposed road development, and (iii) the likely significant effects of the proposed road development on a European site between **Thursday 07**th **April** and **Thursday 02**nd **June 2022**. Any submissions/observations must be accompanied by a fee of €0 (except for certain prescribed bodies) and must be received by the Board not later than 5.30 p.m. on the 2nd June 2022.

Such submissions/observations must also include the following information:

- The name of the person making the submission or observation, the name of the person acting on his or her behalf, if any, and the address to which any correspondence relating the application should be sent,
- The subject matter of the submission or observation, and

• The reasons, consideration and arguments on which the submission or observation is based in full (Article 217 of the Planning and Development Regulations 2001, as amended, refers)

Submissions/observations can also be made on the An Bord Pleanála website at the following address: https://online.pleanala.ie/en-ie/sid/observation. Any enquiries relating to the application process should be directed to the Strategic Infrastructure Development Section of An Bord Pleanála (Tel. 01-8588100).

A person may question the validity of any decision by the Board on a proposed road development by way of an application for judicial review under the Rules of the Superior Courts (and in particular Order 84 of the Rules of the Superior Courts contained in S.I. No. 15 of 1986 as amended) and in accordance with sections 50, 50A and 50B of the Planning and Development Act 2000 (as amended).

Practical information on the review mechanism can also be accessed under the heading: "Legal Notices - Judicial Review Notice" on An Bord Pleanála website www.pleanala.ie. This information is also available on the Citizens Information Service website www.citizensinformation.ie.

Signed: Date of erection of site notice: 07/04/2022

Aidan Gallagher

Head of Bus Connects Dublin Infrastructure,

National Transport Authority

SCHEDULE (EXTRACT) PART I

Lands Being Permanently Acquired

Number on map deposited at NTA	Quantity, Description and situation of land		Owners or Reputed Owners	Lessees or Reputed Lessees	-	
1000(9).1f	Area (Ha): Area (m2): Description: County: Address:	0.01672 167.2 Recreational Dublin Land between Malahide Road and Buttercup Estate, Darndale, Dublin 17	Dublin City Council, Civic Offices, Wood Quay, Dublin 8, D08 RF3F	None	Owner(s)	

SCHEDULE (EXTRACT) PART II

Lands Being Temporarily Acquired

Number on map deposited at NTA	Quantity, Description and situation of land		Owners or Reputed Owners	Lessees or Reputed Lessees	Occupiers	
1000(10).2f	Area (Ha): Area (m2): Description: County: Address:	0.48129 4812.9 Recreational Dublin Land between Malahide Road and Buttercup Estate, Darndale, Dublin 17	Dublin City Council, Civic Offices, Wood Quay, Dublin 8, D08 RF3F	None	Owner(s)	

C-7



LANDS BEING PERMANENTLY ACQUIRED*

720620, 740276

Legend:

National Transport Authority

1001(2).2d

Clongriffin to City Centre Core Bus Corridor Scheme Compulsory Purchase Order 2022

Land Acquisition Map

100

101

1000(9).1f

1000(10).2f

LANDS BEING TEMPORARILY ACQUIRED**

**SCHEDULE PART II (Shaded in Grey)

Rev. Date Description Appr.

M01 08/03/22 ISSUED FOR PLANNING APPLICATION CA

Dublin C

Design Craw
Chec







CLONGRIFFIN TO CITY CENTRE CORE BUS CORRIDOR SCHEME COMPULSORY PURCHASE ORDER 2022 SITE NOTICE

NOTICE IS HEREBY GIVEN THAT THE NATIONAL TRANSPORT AUTHORITY HAS MADE:

CLONGRIFFIN TO CITY CENTRE CORE BUS CORRIDOR SCHEME COMPULSORY PURCHASE ORDER 2022

WHICH IS BEING SUBMITTED TO AN BORD PLEANÁLA FOR CONFIRMATION

IF CONFIRMED, THIS ORDER WILL AUTHORISE THE NATIONAL TRANSPORT AUTHORITY TO ACQUIRE COMPULSORILY THE FOLLOWING LAND AS DESCRIBED IN PART I OF THE SCHEDULE (SEE ACCOMPANYING EXTRACT) FOR THE PURPOSES OF CONSTRUCTION OF THE CLONGRIFFIN TO CITY CENTRE CORE BUS CORRIDOR SCHEME FOR THE PURPOSES OF FACILITATING PUBLIC TRANSPORT, AND TOGETHER WITH ALL ANCILLARY AND CONSEQUENTIAL WORKS ASSOCIATED THEREWITH.

A copy of the order and of the maps referred to in it may be seen at:

National Transport Authority
Dún Scéine
Harcourt Lane
Dublin 2
D02 WT20

An Bord Pleanála, 64 Marlborough Street, Dublin 1, D01 V902

on working days between the hours of 9:15am and 5:30pm from Thursday 07th of April 2022 to Thursday 02nd June 2022.

A copy of the order and of the maps referred to in it are also available on the National Transport Authority website for the Clongriffin to City Centre Core Bus Corridor Scheme at: www.clongriffinscheme.ie

Any objection to the order should be made in writing to An Bord Pleanála (Strategic Infrastructure Division), 64 Marlborough Street, Dublin 1, D01 V902, so as to reach the said Board before 5.30pm on the 02nd day of June 2022.

Additional information in relation to the Clongriffin to City Centre Core Bus Corridor Scheme including a copy of the Environmental Impact Assessment Report (EIAR) and the Natura Impact Statement (NIS) are also available at the above location for inspection and/or purchase (in the case of the EIAR/NIS) and for inspection and downloading on the above mentioned website. Submissions/observations may be made in writing to An Bord Pleanála in relation to (i) the likely effects on the environment of the proposed road development, if carried out, (ii) the implications of the proposed road development, if carried out, for proper planning and sustainable development in the area in which it is proposed to situate the proposed road development, and (iii) the likely significant effects of the proposed road development on a European site between **Thursday 07**th **April** and **Thursday 02**nd **June 2022.** Any submissions/observations must be accompanied by a fee of €0 (except for certain prescribed bodies) and must be received by the Board not later than 5.30 p.m. on the 2nd June 2022.

Such submissions/observations must also include the following information:

- The name of the person making the submission or observation, the name of the person acting on his or her behalf, if any, and the address to which any correspondence relating the application should be sent,
- The subject matter of the submission or observation, and

• The reasons, consideration and arguments on which the submission or observation is based in full (Article 217 of the Planning and Development Regulations 2001, as amended, refers)

Submissions/observations can also be made on the An Bord Pleanála website at the following address: https://online.pleanala.ie/en-ie/sid/observation. Any enquiries relating to the application process should be directed to the Strategic Infrastructure Development Section of An Bord Pleanála (Tel. 01-8588100).

A person may question the validity of any decision by the Board on a proposed road development by way of an application for judicial review under the Rules of the Superior Courts (and in particular Order 84 of the Rules of the Superior Courts contained in S.I. No. 15 of 1986 as amended) and in accordance with sections 50, 50A and 50B of the Planning and Development Act 2000 (as amended).

Practical information on the review mechanism can also be accessed under the heading: "Legal Notices - Judicial Review Notice" on An Bord Pleanála website www.pleanala.ie. This information is also available on the Citizens Information Service website www.citizensinformation.ie.

Date of erection of site notice: 07/04/2022

Signed:

Aidan Gallagher

Head of Bus Connects Dublin Infrastructure,

National Transport Authority

SCHEDULE (EXTRACT) PART I

Lands Being Permanently Acquired

= -		y, Description and action of land	Owners or Reputed Owners	Lessees or Reputed Lessees	Occupiers
1000(11).1f	Area (Ha): Area (m2): Description: County: Address:	0.17276 1727.6 Recreational Dublin Plot on Western Side of Malahide Road at Darndale Roundabout, Dublin	Dublin City Council, Civic Offices, Wood Quay, Dublin 8, D08 RF3F	None	Owner(s)

C-8



720599, 740160

"alahide Road

LANDS BEING PERMANENTLY ACQUIRED* * SCHEDULE PART I (Shaded in Grey)



LANDS BEING TEMPORARILY ACQUIRED** **SCHEDULE PART II (Shaded in Grey)

15a



Public rights of way to be extinguished listed in the SCHEDULE PART III (Section A)

Public rights of way to be restricted or otherwise interfered with listed in the SCHEDULE PART III (Section B)



Private rights to be acquired listed in the SCHEDULE PART IV (Section A)



otherwise interfered with listed in the SCHEDULE PART IV (Section B)



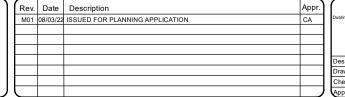
Private rights to be temporarily restricted or otherwise interfered with listed in the SCHEDULE PART IV (Section C)



National Transport Authority

12a

Clongriffin to City Centre Core Bus Corridor Scheme Compulsory Purchase Order 2022 Land Acquisition Map



 Designed: ME
 File Name:

 Drawn:
 JH

 BCIDA-CPO-PDV_SP-0001_XX_00-DR-GG-0006
 0001-SM-0006 1:500 (A3) 08/03/22

Lands to be Compulsorily Acquired Server Map







CLONGRIFFIN TO CITY CENTRE CORE BUS CORRIDOR SCHEME COMPULSORY PURCHASE ORDER 2022 SITE NOTICE

NOTICE IS HEREBY GIVEN THAT THE NATIONAL TRANSPORT AUTHORITY HAS MADE:

CLONGRIFFIN TO CITY CENTRE CORE BUS CORRIDOR SCHEME COMPULSORY PURCHASE ORDER 2022

WHICH IS BEING SUBMITTED TO AN BORD PLEANÁLA FOR CONFIRMATION

IF CONFIRMED, THIS ORDER WILL AUTHORISE THE NATIONAL TRANSPORT AUTHORITY TO ACQUIRE COMPULSORILY THE FOLLOWING LAND AS DESCRIBED IN PART I OF THE SCHEDULE (SEE ACCOMPANYING EXTRACT) FOR THE PURPOSES OF CONSTRUCTION OF THE CLONGRIFFIN TO CITY CENTRE CORE BUS CORRIDOR SCHEME FOR THE PURPOSES OF FACILITATING PUBLIC TRANSPORT, AND TOGETHER WITH ALL ANCILLARY AND CONSEQUENTIAL WORKS ASSOCIATED THEREWITH.

A copy of the order and of the maps referred to in it may be seen at:

National Transport Authority
Dún Scéine
Harcourt Lane
Dublin 2
D02 WT20

An Bord Pleanála, 64 Marlborough Street, Dublin 1, D01 V902

on working days between the hours of 9:15am and 5:30pm from Thursday 07th of April 2022 to Thursday 02nd June 2022.

A copy of the order and of the maps referred to in it are also available on the National Transport Authority website for the Clongriffin to City Centre Core Bus Corridor Scheme at: www.clongriffinscheme.ie

Any objection to the order should be made in writing to An Bord Pleanála (Strategic Infrastructure Division), 64 Marlborough Street, Dublin 1, D01 V902, so as to reach the said Board before 5.30pm on the 02nd day of June 2022.

Additional information in relation to the Clongriffin to City Centre Core Bus Corridor Scheme including a copy of the Environmental Impact Assessment Report (EIAR) and the Natura Impact Statement (NIS) are also available at the above location for inspection and/or purchase (in the case of the EIAR/NIS) and for inspection and downloading on the above mentioned website. Submissions/observations may be made in writing to An Bord Pleanála in relation to (i) the likely effects on the environment of the proposed road development, if carried out, (ii) the implications of the proposed road development, if carried out, for proper planning and sustainable development in the area in which it is proposed to situate the proposed road development, and (iii) the likely significant effects of the proposed road development on a European site between **Thursday 07**th **April** and **Thursday 02**nd **June 2022.** Any submissions/observations must be accompanied by a fee of €0 (except for certain prescribed bodies) and must be received by the Board not later than 5.30 p.m. on the 2nd June 2022.

Such submissions/observations must also include the following information:

- The name of the person making the submission or observation, the name of the person acting on his or her behalf, if any, and the address to which any correspondence relating the application should be sent,
- The subject matter of the submission or observation, and

• The reasons, consideration and arguments on which the submission or observation is based in full (Article 217 of the Planning and Development Regulations 2001, as amended, refers)

Submissions/observations can also be made on the An Bord Pleanála website at the following address: https://online.pleanala.ie/en-ie/sid/observation. Any enquiries relating to the application process should be directed to the Strategic Infrastructure Development Section of An Bord Pleanála (Tel. 01-8588100).

A person may question the validity of any decision by the Board on a proposed road development by way of an application for judicial review under the Rules of the Superior Courts (and in particular Order 84 of the Rules of the Superior Courts contained in S.I. No. 15 of 1986 as amended) and in accordance with sections 50, 50A and 50B of the Planning and Development Act 2000 (as amended).

Practical information on the review mechanism can also be accessed under the heading: "Legal Notices - Judicial Review Notice" on An Bord Pleanála website www.pleanala.ie. This information is also available on the Citizens Information Service website www.citizensinformation.ie.

Signed: Date of erection of site notice: 07/04/2022

Aidan Gallagher

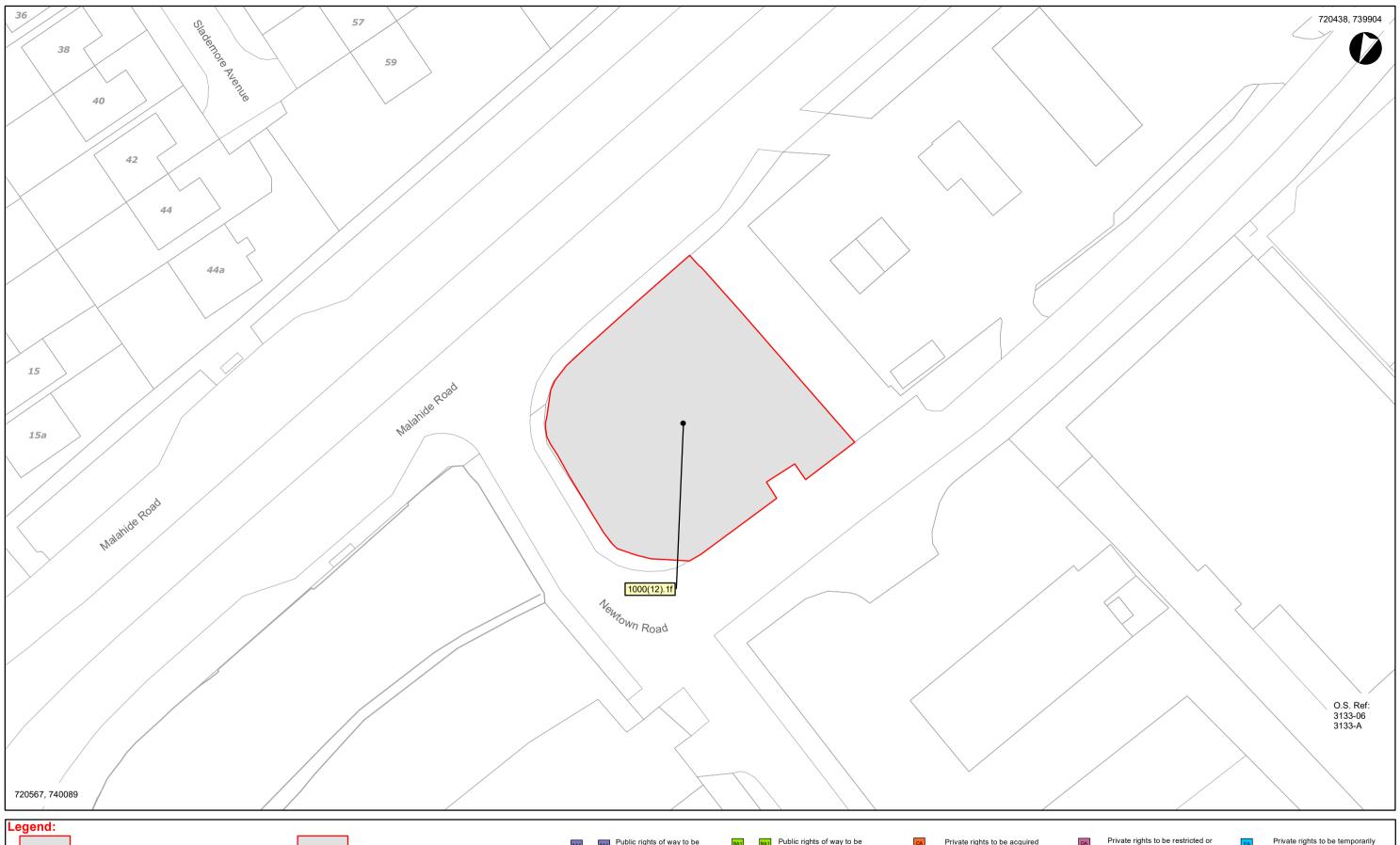
Head of Bus Connects Dublin Infrastructure,

National Transport Authority

SCHEDULE (EXTRACT) PART I

Lands Being Permanently Acquired

Number on map deposited at NTA	deposited at situation of		Owners or Reputed Owners	Lessees or Reputed Lessees	Occupiers
1000(12).1f	Area (Ha): Area (m2): Description: County: Address:	0.10752 1075.2 Recreational Dublin Green area north of Newtown Service Station, Malahide, Dublin 17	Dublin City Council, Civic Offices, Wood Quay, Dublin 8, D08 RF3F	None	Owner(s)





LANDS BEING PERMANENTLY ACQUIRED* * SCHEDULE PART I (Shaded in Grey)



LANDS BEING TEMPORARILY ACQUIRED** **SCHEDULE PART II (Shaded in Grey)



Public rights of way to be extinguished listed in the SCHEDULE PART III (Section A)



Public rights of way to be restricted or otherwise interfered with listed in the SCHEDULE PART III (Section B)



Private rights to be acquired listed in the SCHEDULE PART IV (Section A)



otherwise interfered with listed in the SCHEDULE PART IV (Section B)



Private rights to be temporarily restricted or otherwise interfered with listed in the SCHEDULE PART IV (Section C)



National Transport Authority

Clongriffin to City Centre Core Bus Corridor Scheme Compulsory Purchase Order 2022 Land Acquisition Map

Rev.	Date	Description	Appr.	
M01	08/03/22	ISSUED FOR PLANNING APPLICATION	CA	Dut
				_
				De
				Dr
				CI Ar

Lands to be Compulsorily Acquired Server Map
 signed: ME
 File Name:

 BWn:
 JH

 BCIDA-CPO-PDV_SP-0001_XX_00-DR-GG-0007

 ecked: MB
 Scale:

 1:500
 (A3)

 proved: CA
 Date:

 08/03/22
 0001-SM-0007







CLONGRIFFIN TO CITY CENTRE CORE BUS CORRIDOR SCHEME COMPULSORY PURCHASE ORDER 2022 SITE NOTICE

NOTICE IS HEREBY GIVEN THAT THE NATIONAL TRANSPORT AUTHORITY HAS MADE:

CLONGRIFFIN TO CITY CENTRE CORE BUS CORRIDOR SCHEME COMPULSORY PURCHASE ORDER 2022

WHICH IS BEING SUBMITTED TO AN BORD PLEANÁLA FOR CONFIRMATION

IF CONFIRMED, THIS ORDER WILL AUTHORISE THE NATIONAL TRANSPORT AUTHORITY TO ACQUIRE COMPULSORILY THE FOLLOWING LAND AS DESCRIBED IN PART I OF THE SCHEDULE (SEE ACCOMPANYING EXTRACT) FOR THE PURPOSES OF CONSTRUCTION OF THE CLONGRIFFIN TO CITY CENTRE CORE BUS CORRIDOR SCHEME FOR THE PURPOSES OF FACILITATING PUBLIC TRANSPORT, AND TOGETHER WITH ALL ANCILLARY AND CONSEQUENTIAL WORKS ASSOCIATED THEREWITH.

A copy of the order and of the maps referred to in it may be seen at:

National Transport Authority
Dún Scéine
Harcourt Lane
Dublin 2
D02 WT20

An Bord Pleanála, 64 Marlborough Street, Dublin 1, D01 V902

on working days between the hours of 9:15am and 5:30pm from Thursday 07th of April 2022 to Thursday 02nd June 2022.

A copy of the order and of the maps referred to in it are also available on the National Transport Authority website for the Clongriffin to City Centre Core Bus Corridor Scheme at: www.clongriffinscheme.ie

Any objection to the order should be made in writing to An Bord Pleanála (Strategic Infrastructure Division), 64 Marlborough Street, Dublin 1, D01 V902, so as to reach the said Board before 5.30pm on the 02nd day of June 2022.

Additional information in relation to the Clongriffin to City Centre Core Bus Corridor Scheme including a copy of the Environmental Impact Assessment Report (EIAR) and the Natura Impact Statement (NIS) are also available at the above location for inspection and/or purchase (in the case of the EIAR/NIS) and for inspection and downloading on the above mentioned website. Submissions/observations may be made in writing to An Bord Pleanála in relation to (i) the likely effects on the environment of the proposed road development, if carried out, (ii) the implications of the proposed road development, if carried out, for proper planning and sustainable development in the area in which it is proposed to situate the proposed road development, and (iii) the likely significant effects of the proposed road development on a European site between **Thursday 07**th **April** and **Thursday 02**nd **June 2022.** Any submissions/observations must be accompanied by a fee of €0 (except for certain prescribed bodies) and must be received by the Board not later than 5.30 p.m. on the 2nd June 2022.

Such submissions/observations must also include the following information:

- The name of the person making the submission or observation, the name of the person acting on his or her behalf, if any, and the address to which any correspondence relating the application should be sent,
- The subject matter of the submission or observation, and

• The reasons, consideration and arguments on which the submission or observation is based in full (Article 217 of the Planning and Development Regulations 2001, as amended, refers)

Submissions/observations can also be made on the An Bord Pleanála website at the following address: https://online.pleanala.ie/en-ie/sid/observation. Any enquiries relating to the application process should be directed to the Strategic Infrastructure Development Section of An Bord Pleanála (Tel. 01-8588100).

A person may question the validity of any decision by the Board on a proposed road development by way of an application for judicial review under the Rules of the Superior Courts (and in particular Order 84 of the Rules of the Superior Courts contained in S.I. No. 15 of 1986 as amended) and in accordance with sections 50, 50A and 50B of the Planning and Development Act 2000 (as amended).

Practical information on the review mechanism can also be accessed under the heading: "Legal Notices - Judicial Review Notice" on An Bord Pleanála website www.pleanala.ie. This information is also available on the Citizens Information Service website www.citizensinformation.ie.

Date of erection of site notice: 07/04/2022

Signed:

Aidan Gallagher

Head of Bus Connects Dublin Infrastructure,

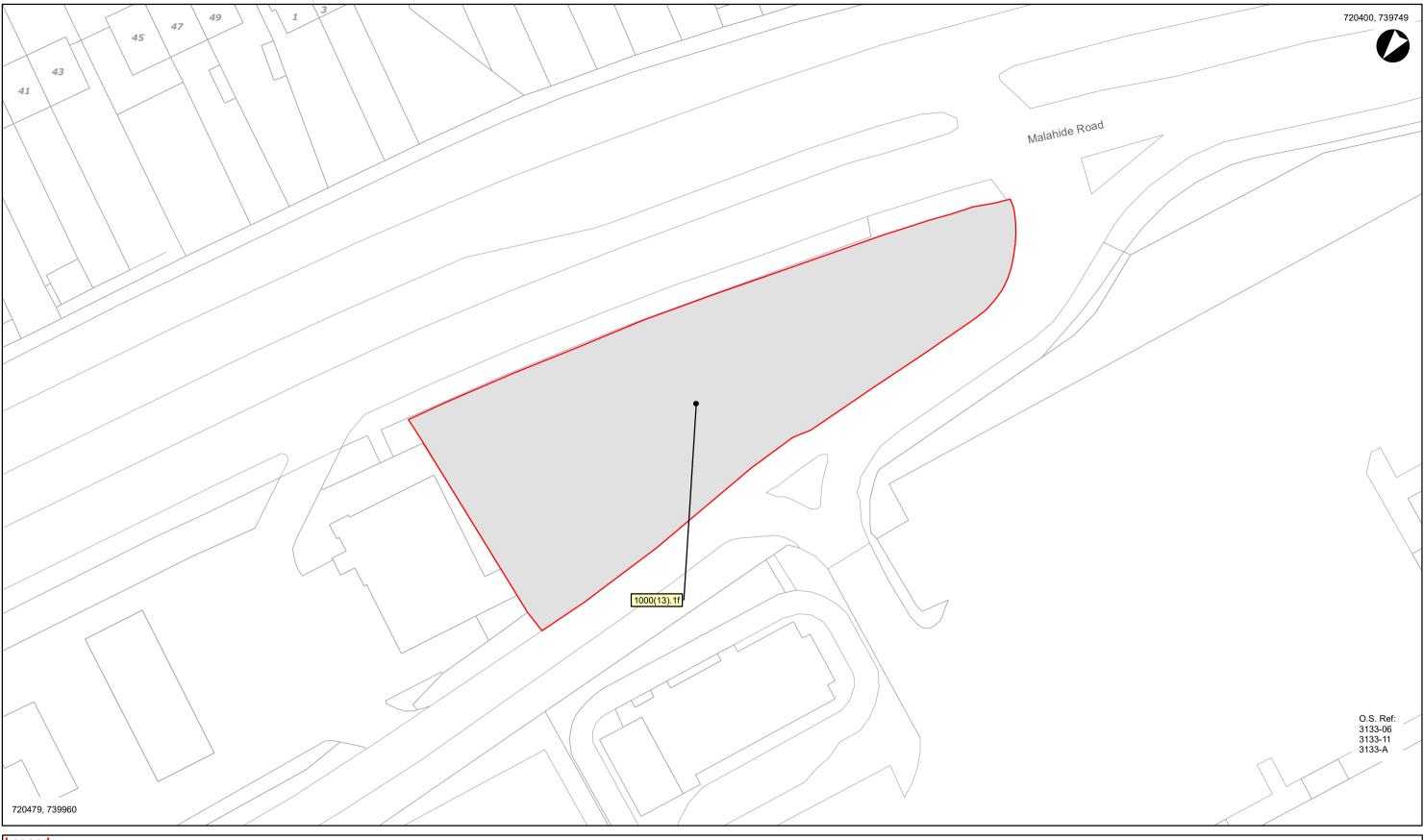
National Transport Authority

SCHEDULE (EXTRACT) PART I

Lands Being Permanently Acquired

Number on map deposited at NTA	Quantity, Description and situation of land		Owners or Reputed Owners	Lessees or Reputed Lessees	Occupiers
1000(13).1f	Area (Ha): Area (m2): Description: County: Address:	0.19776 1977.6 Recreational Dublin Green area south of Newtown Service Station, Malahide Road, Dublin 17	Dublin City Council, Civic Offices, Wood Quay, Dublin 8, D08 RF3F	None	Owner(s)

D-10





1001(1).1d

LANDS BEING PERMANENTLY ACQUIRED* * SCHEDULE PART I (Shaded in Grey)



LANDS BEING TEMPORARILY ACQUIRED** **SCHEDULE PART II (Shaded in Grey)



Public rights of way to be extinguished listed in the SCHEDULE PART III (Section A)



Public rights of way to be restricted or otherwise interfered with listed in the SCHEDULE PART III (Section B)



Private rights to be acquired listed in the SCHEDULE PART IV (Section A)



Private rights to be restricted or otherwise interfered with listed in the SCHEDULE PART IV (Section B)



Private rights to be temporarily restricted or otherwise interfered with listed in the SCHEDULE PART IV (Section C)



National Transport Authority

Clongriffin to City Centre Core Bus Corridor Scheme Compulsory Purchase Order 2022 Land Acquisition Map

1	Rev.	Date	Description	Appr.	1 (
	M01	08/03/22	ISSUED FOR PLANNING APPLICATION	CA	Du
					Ш
					H
					╽┢
					D
					С
					ΙŒ

Lands to be Compulsorily Acquired Server Map								
Dublin City Council								
Designed: ME	File Name:		Drawing No.	Rev.				
Drawn: JH	BCIDA-CPO-F	PDV_SP-0001_XX_00-DR-GG-0009	_					
Checked: MB	Scale:	1:500 (A3)	0001-SM-0009	M01				
Approved: CA	Date:	08/03/22						







CLONGRIFFIN TO CITY CENTRE CORE BUS CORRIDOR SCHEME COMPULSORY PURCHASE ORDER 2022 SITE NOTICE

NOTICE IS HEREBY GIVEN THAT THE NATIONAL TRANSPORT AUTHORITY HAS MADE:

CLONGRIFFIN TO CITY CENTRE CORE BUS CORRIDOR SCHEME COMPULSORY PURCHASE ORDER 2022

WHICH IS BEING SUBMITTED TO AN BORD PLEANÁLA FOR CONFIRMATION

IF CONFIRMED, THIS ORDER WILL AUTHORISE THE NATIONAL TRANSPORT AUTHORITY TO ACQUIRE COMPULSORILY THE FOLLOWING LAND AND/OR RIGHTS DESCRIBED IN PART I AND PART IV (SECTION A) OF THE SCHEDULE (SEE ACCOMPANYING EXTRACT) FOR THE PURPOSES OF CONSTRUCTION OF THE CLONGRIFFIN TO CITY CENTRE CORE BUS CORRIDOR SCHEME FOR THE PURPOSES OF FACILITATING PUBLIC TRANSPORT, AND TOGETHER WITH ALL ANCILLARY AND CONSEQUENTIAL WORKS ASSOCIATED THEREWITH.

A copy of the order and of the maps referred to in it may be seen at:

National Transport Authority
Dún Scéine
Harcourt Lane
Dublin 2
D02 WT20

An Bord Pleanála, 64 Marlborough Street, Dublin 1, D01 V902

on working days between the hours of 9:15am and 5:30pm from Thursday 07th of April 2022 to Thursday 02nd June 2022

A copy of the order and of the maps referred to in it are also available on the National Transport Authority website for the Clongriffin to City Centre Core Bus Corridor Scheme at: www.clongriffinscheme.ie

Any objection to the order should be made in writing to An Bord Pleanála (Strategic Infrastructure Division), 64 Marlborough Street, Dublin 1, D01 V902, so as to reach the said Board before 5.30pm on the 02nd day of June 2022.

Additional information in relation to the Clongriffin to City Centre Core Bus Corridor Scheme including a copy of the Environmental Impact Assessment Report (EIAR) and the Natura Impact Statement (NIS) are also available at the above location for inspection and/or purchase (in the case of the EIAR/NIS) and for inspection and downloading on the above mentioned website. Submissions/observations may be made in writing to An Bord Pleanála in relation to (i) the likely effects on the environment of the proposed road development, if carried out, (ii) the implications of the proposed road development, if carried out, for proper planning and sustainable development in the area in which it is proposed to situate the proposed road development, and (iii) the likely significant effects of the proposed road development on a European site between **Thursday 07**th **April** and **Thursday 02**nd **June 2022.** Any submissions/observations must be accompanied by a fee of €50 (except for certain prescribed bodies) and must be received by the Board not later than 5.30 p.m. on the 2nd June 2022.

Such submissions/observations must also include the following information:

- The name of the person making the submission or observation, the name of the person acting on his or her behalf, if any, and the address to which any correspondence relating the application should be sent,
- The subject matter of the submission or observation, and
- The reasons, consideration and arguments on which the submission or observation is based in full (Article 217 of the Planning and Development Regulations 2001, as amended, refers)

Submissions/observations can also be made on the An Bord Pleanála website at the following address: https://online.pleanala.ie/en-ie/sid/observation. Any enquiries relating to the application process should be directed to the Strategic Infrastructure Development Section of An Bord Pleanála (Tel. 01-8588100).

A person may question the validity of any decision by the Board on a proposed road development by way of an application for judicial review under the Rules of the Superior Courts (and in particular Order 84 of the Rules of the Superior Courts contained in S.I. No. 15 of 1986 as amended) and in accordance with sections 50, 50A and 50B of the Planning and Development Act 2000 (as amended).

Practical information on the review mechanism can also be accessed under the heading: "Legal Notices - Judicial Review Notice" on An Bord Pleanála website www.pleanala.ie. This information is also available on the Citizens Information Service website www.citizensinformation.ie.

Signed:

Date of erection of site notice: 07/04/2022

Aidan Gallagher

Head of Bus Connects Dublin Infrastructure,

National Transport Authority

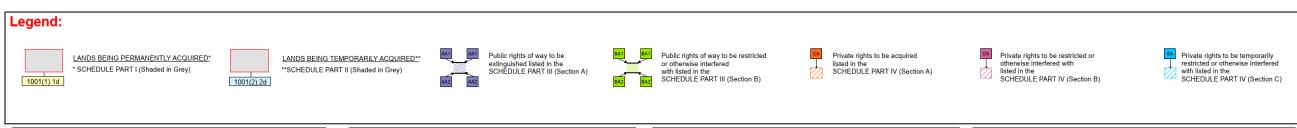
SCHEDULE (EXTRACT) PART I Lands Being Permanently Acquired

Number on map deposited at	Quantity, Description and situation of land		Owners or Reputed Owners	Lessees or Reputed Lessees	Occupiers
NTA 1003(1).1f	Area (Ha): Area (m2): Description: County: Address:	0.12449 1244.9 Recreational Dublin Open space between 45&47 Ayrfield Drive, Dublin 13	Mrs. Eileen Harnett, 17A Hillview, Rathcoole, Co. Dublin Mr. Jeremiah Harnett, 17A Hillview, Rathcoole, Co. Dublin	None	Dublin City Council, Civic Offices, Wood Quay, Dublin 8, D08 RF3F Eircom Ltd., Eir Network Management Centre, 2022 Bianconi Avenue, Citywest Business Campus, Dublin 24, D24HX03 Electricity Supply Board, Two Gateway, East Wall Road, Dublin 3, D03 A995

SCHEDULE (EXTRACT) PART IV (SECTION A) Description of private rights to be acquired

Reference Number	Description	Owners or reputed owners of the Right to be Acquired
CE	All private rights within the area shaded orange and labelled 'CE' on the Deposit Map reference 0001-DM-0004 associated with plot reference	Dublin City Council, Civic Offices,
	1003(1).1f as described in Part I of the Schedule.	Wood Quay, Dublin 8, D08 RF3F
		Eircom Ltd., Eir Network Management Centre, 2022 Bianconi Avenue, Citywest Business Campus, Dublin 24, D24HX03
		Electricity Supply Board, Two Gateway, East Wall Road,
		Dublin 3, D03 A995







National Transport Authority

Clongriffin to City Centre Core Bus Corridor Scheme Compulsory Purchase Order 2022

> Sheet 4 of 11 Land Acquisition Map

Rev. M01	Date	Description ISSUED FOR PLANNING APPLICATION	Appr.	Lands to be Compulsorily Acquired Deposit Map				
IVIOT	00/03/22	ISSUED FOR FERMINION FEDATION	UA .	Sheet 4 of 11				
						Sileet 4 of 11		
				Designed:	ME	File Name:	Drawing No.	Rev.
				Drawn:	JH	BCIDA-CPO-PDV_SI-0001_XX_00-DR-GG-0004	0004 DM 0004	1404
				Checked:	MB	Scale: 1:500 (A1)	0001-DM-0004	M01
				Approved:	CA	Date: 08/03/22		







CLONGRIFFIN TO CITY CENTRE CORE BUS CORRIDOR SCHEME COMPULSORY PURCHASE ORDER 2022 SITE NOTICE

NOTICE IS HEREBY GIVEN THAT THE NATIONAL TRANSPORT AUTHORITY HAS MADE:

CLONGRIFFIN TO CITY CENTRE CORE BUS CORRIDOR SCHEME COMPULSORY PURCHASE ORDER 2022

WHICH IS BEING SUBMITTED TO AN BORD PLEANÁLA FOR CONFIRMATION

IF CONFIRMED, THIS ORDER WILL AUTHORISE THE NATIONAL TRANSPORT AUTHORITY TO ACQUIRE COMPULSORILY THE FOLLOWING LAND AND/OR RIGHTS DESCRIBED IN PART I AND PART IV (SECTION A) OF THE SCHEDULE (SEE ACCOMPANYING EXTRACT) FOR THE PURPOSES OF CONSTRUCTION OF THE CLONGRIFFIN TO CITY CENTRE CORE BUS CORRIDOR SCHEME FOR THE PURPOSES OF FACILITATING PUBLIC TRANSPORT, AND TOGETHER WITH ALL ANCILLARY AND CONSEQUENTIAL WORKS ASSOCIATED THEREWITH.

A copy of the order and of the maps referred to in it may be seen at:

National Transport Authority
Dún Scéine
Harcourt Lane
Dublin 2
D02 WT20

An Bord Pleanála, 64 Marlborough Street, Dublin 1, D01 V902

on working days between the hours of 9:15am and 5:30pm from Thursday 07th of April 2022 to Thursday 02nd June 2022

A copy of the order and of the maps referred to in it are also available on the National Transport Authority website for the Clongriffin to City Centre Core Bus Corridor Scheme at: www.clongriffinscheme.ie

Any objection to the order should be made in writing to An Bord Pleanála (Strategic Infrastructure Division), 64 Marlborough Street, Dublin 1, D01 V902, so as to reach the said Board before 5.30pm on the 02nd day of June 2022.

Additional information in relation to the Clongriffin to City Centre Core Bus Corridor Scheme including a copy of the Environmental Impact Assessment Report (EIAR) and the Natura Impact Statement (NIS) are also available at the above location for inspection and/or purchase (in the case of the EIAR/NIS) and for inspection and downloading on the above mentioned website. Submissions/observations may be made in writing to An Bord Pleanála in relation to (i) the likely effects on the environment of the proposed road development, if carried out, (ii) the implications of the proposed road development, if carried out, for proper planning and sustainable development in the area in which it is proposed to situate the proposed road development, and (iii) the likely significant effects of the proposed road development on a European site between **Thursday 07**th **April** and **Thursday 02**nd **June 2022.** Any submissions/observations must be accompanied by a fee of €50 (except for certain prescribed bodies) and must be received by the Board not later than 5.30 p.m. on the 2nd June 2022.

Such submissions/observations must also include the following information:

- The name of the person making the submission or observation, the name of the person acting on his or her behalf, if any, and the address to which any correspondence relating the application should be sent,
- The subject matter of the submission or observation, and
- The reasons, consideration and arguments on which the submission or observation is based in full (Article 217 of the Planning and Development Regulations 2001, as amended, refers)

Submissions/observations can also be made on the An Bord Pleanála website at the following address: https://online.pleanala.ie/en-ie/sid/observation. Any enquiries relating to the application process should be directed to the Strategic Infrastructure Development Section of An Bord Pleanála (Tel. 01-8588100).

A person may question the validity of any decision by the Board on a proposed road development by way of an application for judicial review under the Rules of the Superior Courts (and in particular Order 84 of the Rules of the Superior Courts contained in S.I. No. 15 of 1986 as amended) and in accordance with sections 50, 50A and 50B of the Planning and Development Act 2000 (as amended).

Practical information on the review mechanism can also be accessed under the heading: "Legal Notices - Judicial Review Notice" on An Bord Pleanála website www.pleanala.ie. This information is also available on the Citizens Information Service website www.citizensinformation.ie.

Signed: All Cll

Date of erection of site notice: 07/04/2022

Aidan Gallagher

Head of Bus Connects Dublin Infrastructure,

National Transport Authority

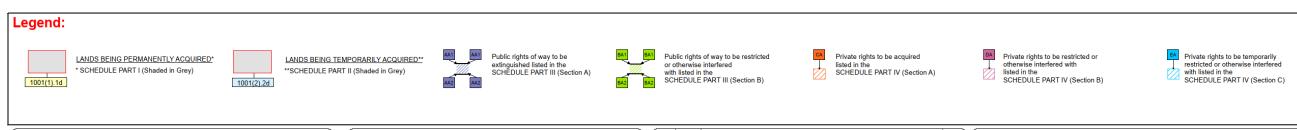
SCHEDULE (EXTRACT) PART I Lands Being Permanently Acquired

Number on map	Quantity, Description and		Owners or Reputed	Lessees or Reputed	Occupiers
deposited at		ation of land	Owners	Lessees	
NTA					
1003(1).1f	Area (Ha): Area (m2): Description: County: Address:	0.12449 1244.9 Recreational Dublin Open space between 45&47 Ayrfield Drive, Dublin 13	Mrs. Eileen Harnett, 17A Hillview, Rathcoole, Co. Dublin Mr. Jeremiah Harnett, 17A Hillview, Rathcoole, Co. Dublin	None	Dublin City Council, Civic Offices, Wood Quay, Dublin 8, D08 RF3F Eircom Ltd., Eir Network Management Centre, 2022 Bianconi Avenue, Citywest Business Campus, Dublin 24, D24HX03 Electricity Supply Board, Two Gateway, East Wall Road, Dublin 3, D03 A995

SCHEDULE (EXTRACT) PART IV (SECTION A) Description of private rights to be acquired

Reference Number	Description	Owners or reputed owners of the Right to be Acquired
CE	All private rights within the area shaded orange and labelled 'CE' on the Deposit Map reference 0001-DM-0004 associated with plot reference 1003(1).1f as described in Part I of the Schedule.	Dublin City Council, Civic Offices, Wood Quay,
		Dublin 8, D08 RF3F
		Eircom Ltd., Eir Network Management Centre, 2022 Bianconi Avenue, Citywest Business Campus, Dublin 24, D24HX03
		Electricity Supply Board, Two Gateway, East Wall Road, Dublin 3, D03 A995







National Transport Authority

Clongriffin to City Centre Core Bus Corridor Scheme Compulsory Purchase Order 2022

> Sheet 4 of 11 Land Acquisition Map

Rev.	Date 08/03/22	Description ISSUED FOR PLANNING APPLICATION	Appr.	Lands to be Compulsorily Acquired Deposit Map				
	00.00.22			Sheet 4 of 11				
					File Name: BCIDA-CPO-PDV_SI-00	04 VV 00 DB GG 0004	Drawing No.	Rev.
				Drawn: JH	BCIDA-CFO-FDV_3I-00	71_XX_00-DR-GG-0004	0001-DM-0004	M01
				Checked: MB	Scale: 1:50	(A1)	0001-DW-0004	WOI
\Box				Approved: CA	Date: 08/0)3/22		







CLONGRIFFIN TO CITY CENTRE CORE BUS CORRIDOR SCHEME COMPULSORY PURCHASE ORDER 2022 SITE NOTICE

NOTICE IS HEREBY GIVEN THAT THE NATIONAL TRANSPORT AUTHORITY HAS MADE:

CLONGRIFFIN TO CITY CENTRE CORE BUS CORRIDOR SCHEME COMPULSORY PURCHASE ORDER 2022

WHICH IS BEING SUBMITTED TO AN BORD PLEANÁLA FOR CONFIRMATION

IF CONFIRMED, THIS ORDER WILL AUTHORISE THE NATIONAL TRANSPORT AUTHORITY TO ACQUIRE COMPULSORILY THE FOLLOWING LAND AS DESCRIBED IN PART I AND PART II OF THE SCHEDULE (SEE ACCOMPANYING EXTRACT) FOR THE PURPOSES OF CONSTRUCTION OF THE CLONGRIFFIN TO CITY CENTRE CORE BUS CORRIDOR SCHEME FOR THE PURPOSES OF FACILITATING PUBLIC TRANSPORT, AND TOGETHER WITH ALL ANCILLARY AND CONSEQUENTIAL WORKS ASSOCIATED THEREWITH.

A copy of the order and of the maps referred to in it may be seen at:

National Transport Authority
Dún Scéine
Harcourt Lane
Dublin 2
D02 WT20

An Bord Pleanála, 64 Marlborough Street, Dublin 1, D01 V902

on working days between the hours of 9:15am and 5:30pm from Thursday 07th of April 2022 to Thursday 02nd June 2022.

A copy of the order and of the maps referred to in it are also available on the National Transport Authority website for the Clongriffin to City Centre Core Bus Corridor Scheme at: www.clongriffinscheme.ie

Any objection to the order should be made in writing to An Bord Pleanála (Strategic Infrastructure Division), 64 Marlborough Street, Dublin 1, D01 V902, so as to reach the said Board before 5.30pm on the 02nd day of June 2022.

Additional information in relation to the Clongriffin to City Centre Core Bus Corridor Scheme including a copy of the Environmental Impact Assessment Report (EIAR) and the Natura Impact Statement (NIS) are also available at the above location for inspection and/or purchase (in the case of the EIAR/NIS) and for inspection and downloading on the above mentioned website. Submissions/observations may be made in writing to An Bord Pleanála in relation to (i) the likely effects on the environment of the proposed road development, if carried out, (ii) the implications of the proposed road development, if carried out, for proper planning and sustainable development in the area in which it is proposed to situate the proposed road development, and (iii) the likely significant effects of the proposed road development on a European site between **Thursday 07**th **April** and **Thursday 02**nd **June 2022.** Any submissions/observations must be accompanied by a fee of €0 (except for certain prescribed bodies) and must be received by the Board not later than 5.30 p.m. on the 2nd June 2022.

Such submissions/observations must also include the following information:

- The name of the person making the submission or observation, the name of the person acting on his or her behalf, if any, and the address to which any correspondence relating the application should be sent,
- The subject matter of the submission or observation, and

• The reasons, consideration and arguments on which the submission or observation is based in full (Article 217 of the Planning and Development Regulations 2001, as amended, refers)

Submissions/observations can also be made on the An Bord Pleanála website at the following address: https://online.pleanala.ie/en-ie/sid/observation. Any enquiries relating to the application process should be directed to the Strategic Infrastructure Development Section of An Bord Pleanála (Tel. 01-8588100).

A person may question the validity of any decision by the Board on a proposed road development by way of an application for judicial review under the Rules of the Superior Courts (and in particular Order 84 of the Rules of the Superior Courts contained in S.I. No. 15 of 1986 as amended) and in accordance with sections 50, 50A and 50B of the Planning and Development Act 2000 (as amended).

Practical information on the review mechanism can also be accessed under the heading: "Legal Notices - Judicial Review Notice" on An Bord Pleanála website www.pleanala.ie. This information is also available on the Citizens Information Service website www.citizensinformation.ie.

Date of erection of site notice: 07/04/2022

Signed:

Aidan Gallagher

Head of Bus Connects Dublin Infrastructure,

National Transport Authority

SCHEDULE (EXTRACT) PART I

Lands Being Permanently Acquired

Number on map deposited at NTA	Quantity, Description and situation of land		Owners or Reputed Owners	Lessees or Reputed Lessees	Occupiers
1000(14).1f	Area (Ha): Area (m2): Description: County: Address:	0.00150 15.0 Recreational Dublin Plot at Santry River, Malahide Road, Coolock, Co. Dublin	Dublin City Council, Civic Offices, Wood Quay, Dublin 8, D08 RF3F	None	Owner(s)

SCHEDULE (EXTRACT) PART II

Lands Being Temporarily Acquired

Number on map deposited at NTA	Quantity, Description and situation of land		Owners or Reputed Owners	Lessees or Reputed Lessees	Occupiers
1000(15).2f	Area (Ha): Area (m2): Description: County: Address:	0.00762 76.2 Recreational Dublin Plot at Santry River, Malahide Road, Coolock, Co. Dublin	Dublin City Council, Civic Offices, Wood Quay, Dublin 8, D08 RF3F	None	Owner(s)

© Ordnance Survey Ireland/ Government of Ireland. All rights reserved. Licence Number 2022/OSi_NMA_180 National Transport Authority OSI Mapping has been adjusted in accordance with survey 720035, 739314 58 54 44 46 48 50 52 1000(15).2f Dunree Park 1000(14).1f Malahide Road Malahide Road O.S. Ref: 3133-11 Road 720099, 739530 Legend: Public rights of way to be restricted or otherwise interfered with listed in the SCHEDULE PART III (Section B) Private rights to be temporarily restricted or otherwise interfered with listed in the Public rights of way to be extinguished listed in the SCHEDULE PART III (Section A) Private rights to be restricted or Private rights to be acquired listed in the SCHEDULE PART IV (Section A) otherwise interfered with listed in the SCHEDULE PART IV (Section B) LANDS BEING TEMPORARILY ACQUIRED** LANDS BEING PERMANENTLY ACQUIRED* **SCHEDULE PART II (Shaded in Grey) * SCHEDULE PART I (Shaded in Grey) SCHEDULE PART IV (Section C) 1001(2).2d 1001(1).1d Lands to be Compulsorily Acquired Server Map Rev. Date Description M01 08/03/22 ISSUED FOR PLANNING APPLICATION **Clongriffin to City Centre Core Bus Corridor Scheme** National Transport Authority **Compulsory Purchase Order 2022** Údarás Náisiúnta Iompair 0001-SM-0010 1:500 (A3) 08/03/22 Land Acquisition Map National Transport Authority









CLONGRIFFIN TO CITY CENTRE CORE BUS CORRIDOR SCHEME COMPULSORY PURCHASE ORDER 2022 SITE NOTICE

NOTICE IS HEREBY GIVEN THAT THE NATIONAL TRANSPORT AUTHORITY HAS MADE:

THE NATIONAL TRANSPORT AUTHORITY CLONGRIFFIN TO CITY CENTRE CORE BUS CORRIDOR SCHEME COMPULSORY PURCHASE ORDER 2022

WHICH IS BEING SUBMITTED TO AN BORD PLEANÁLA FOR CONFIRMATION

IF CONFIRMED, THIS ORDER WILL AUTHORISE THE NATIONAL TRANSPORT AUTHORITY TO ACQUIRE COMPULSORILY THE FOLLOWING LAND AND/OR RIGHTS DESCRIBED IN PART I AND PART IV (SECTION A) OF THE SCHEDULE (SEE ACCOMPANYING EXTRACTS) FOR THE PURPOSES OF CONSTRUCTION OF THE CLONGRIFFIN TO CITY CENTRE CORE BUS CORRIDOR SCHEME FOR THE PURPOSES OF FACILITATING PUBLIC TRANSPORT, AND TOGETHER WITH ALL ANCILLARY AND CONSEQUENTIAL WORKS ASSOCIATED THEREWITH.

A copy of the order and of the maps referred to in it may be seen at:

National Transport Authority
Dún Scéine
Harcourt Lane
Dublin 2
D02 WT20

An Bord Pleanála, 64 Marlborough Street, Dublin 1, D01 V902

on working days between the hours of 9:15am and 5:30pm from Thursday 07th of April 2022 to Thursday 02nd June 2022.

A copy of the order and of the maps referred to in it are also available on the National Transport Authority website for the Clongriffin to City Centre Core Bus Corridor Scheme at: www.clongriffinscheme.ie

Any objection to the order should be made in writing to An Bord Pleanála (Strategic Infrastructure Division), 64 Marlborough Street, Dublin 1, D01 V902, so as to reach the said Board before 5.30pm on the 02nd day of June 2022.

Additional information in relation to the Clongriffin to City Centre Core Bus Corridor Scheme including a copy of the Environmental Impact Assessment Report (EIAR) and the Natura Impact Statement (NIS) are also available at the above location for inspection and/or purchase (in the case of the EIAR/NIS) and for inspection and downloading on the above mentioned website. Submissions/observations may be made in writing to An Bord Pleanála in relation to (i) the likely effects on the environment of the proposed road development, if carried out, (ii) the implications of the proposed road development, if carried out, for proper planning and sustainable development in the area in which it is proposed to situate the proposed road development, and (iii) the likely significant effects of the proposed road development on a European site between **Thursday 07**th **April** and **Thursday 02**nd **June 2022.** Any submissions/observations must be accompanied by a fee of €50 (except for certain prescribed bodies) and must be received by the Board not later than 5.30 p.m. on the 2nd June 2022.

Such submissions/observations must also include the following information:

- The name of the person making the submission or observation, the name of the person acting on his or her behalf, if any, and the address to which any correspondence relating the application should be sent,
- The subject matter of the submission or observation, and
- The reasons, consideration and arguments on which the submission or observation is based in full (Article 217 of the Planning and Development Regulations 2001, as amended, refers)

Submissions/observations can also be made on the An Bord Pleanála website at the following address: https://online.pleanala.ie/en-ie/sid/observation. Any enquiries relating to the application process should be directed to the Strategic Infrastructure Development Section of An Bord Pleanála (Tel. 01-8588100).

A person may question the validity of any decision by the Board on a proposed road development by way of an application for judicial review under the Rules of the Superior Courts (and in particular Order 84 of the Rules of the Superior Courts contained in S.I. No. 15 of 1986 as amended) and in accordance with sections 50, 50A and 50B of the Planning and Development Act 2000 (as amended).

Practical information on the review mechanism can also be accessed under the heading: "Legal Notices - Judicial Review Notice" on An Bord Pleanála website www.pleanala.ie. This information is also available on the Citizens Information Service website www.citizensinformation.ie.

Date of erection of site notice: 07/04/2022

Signed:

Aidan Gallagher

Head of Bus Connects Dublin Infrastructure,

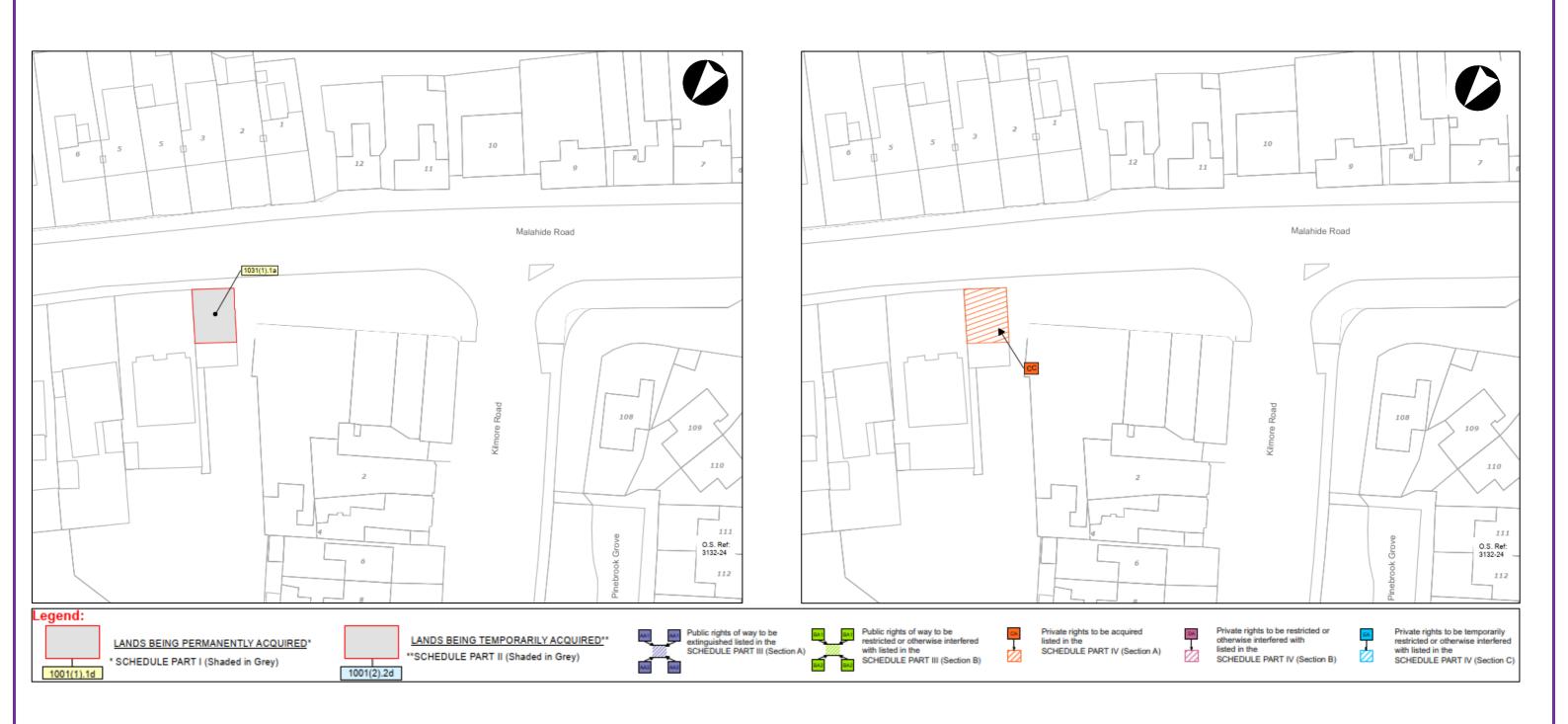
National Transport Authority

SCHEDULE (EXTRACT) PART I Lands Being Permanently Acquired

Number on map deposited at NTA	Quantity, Description and situation of land		Owners or Reputed Owners	Lessees or Reputed Lessees	Occupiers
1031(1).1a	Area (Ha): Area (m2): Description: County: Address:	0.00751 75.1 Access Road Dublin Entrance to The Goblet Car Park, Malahide Road, Artane, Dublin 5	VARIOUS – SEE WEBSITE FOR DETAILS	VARIOUS – SEE WEBSITE FOR DETAILS	VARIOUS – SEE WEBSITE FOR DETAILS

SCHEDULE (EXTRACT) PART IV (SECTION A) Description of private rights to be acquired

ference umber	Description	Owners or reputed owners of the Right to be Acquired
CC	All private rights on the access road within the area shaded orange and labelled 'CC' on the Deposit Map reference 0001-DM-0007 associated with plot reference	VARIOUS – SEE WEBSITE FOR DETAILS
CC	1031(1).1a as described in Part I of the Schedule.	WEDSITE FOR DETAILS











CLONGRIFFIN TO CITY CENTRE CORE BUS CORRIDOR SCHEME COMPULSORY PURCHASE ORDER 2022 SITE NOTICE

NOTICE IS HEREBY GIVEN THAT THE NATIONAL TRANSPORT AUTHORITY HAS MADE:

THE NATIONAL TRANSPORT AUTHORITY CLONGRIFFIN TO CITY CENTRE CORE BUS CORRIDOR SCHEME

COMPULSORY PURCHASE ORDER 2022

WHICH IS BEING SUBMITTED TO AN BORD PLEANÁLA FOR CONFIRMATION

IF CONFIRMED, THIS ORDER WILL AUTHORISE THE NATIONAL TRANSPORT AUTHORITY TO ACQUIRE COMPULSORILY THE FOLLOWING LAND DESCRIBED IN PART I OF THE SCHEDULE (SEE ACCOMPANYING EXTRACT) FOR THE PURPOSES OF CONSTRUCTION OF THE CLONGRIFFIN TO CITY CENTRE CORE BUS CORRIDOR SCHEME FOR THE PURPOSES OF FACILITATING PUBLIC TRANSPORT, AND TOGETHER WITH ALL ANCILLARY AND CONSEQUENTIAL WORKS ASSOCIATED THEREWITH.

A copy of the order and of the maps referred to in it may be seen at:

National Transport Authority
Dún Scéine
Harcourt Lane
Dublin 2
D02 WT20

An Bord Pleanála, 64 Marlborough Street, Dublin 1, D01 V902

on working days between the hours of 9:15am and 5:30pm from Thursday 07th of April 2022 to Thursday 02nd June 2022.

A copy of the order and of the maps referred to in it are also available on the National Transport Authority website for the Clongriffin to City Centre Core Bus Corridor Scheme at: www.clongriffinscheme.ie

Any objection to the order should be made in writing to An Bord Pleanála (Strategic Infrastructure Division), 64 Marlborough Street, Dublin 1, D01 V902, so as to reach the said Board before 5.30pm on the 02nd day of June 2022.

Additional information in relation to the Clongriffin to City Centre Core Bus Corridor Scheme including a copy of the Environmental Impact Assessment Report (EIAR) and the Natura Impact Statement (NIS) are also available at the above location for inspection and/or purchase (in the case of the EIAR/NIS) and for inspection and downloading on the above mentioned website. Submissions/observations may be made in writing to An Bord Pleanála in relation to (i) the likely effects on the environment of the proposed road development, if carried out, (ii) the implications of the proposed road development, if carried out, for proper planning and sustainable development in the area in which it is proposed to situate the proposed road development, and (iii) the likely significant effects of the proposed road development on a European site between **Thursday 07**th **April** and **Thursday 02**nd **June 2022.** Any submissions/observations must be accompanied by a fee of €0 (except for certain prescribed bodies) and must be received by the Board not later than 5.30 p.m. on the 2nd June 2022. Such submissions/observations must also include the following information:

- The name of the person making the submission or observation, the name of the person acting on his or her behalf, if any, and the address to which any correspondence relating the application should be sent,
- The subject matter of the submission or observation, and

• The reasons, consideration and arguments on which the submission or observation is based in full (Article 217 of the Planning and Development Regulations 2001, as amended, refers)

Submissions/observations can also be made on the An Bord Pleanála website at the following address: https://online.pleanala.ie/en-ie/sid/observation. Any enquiries relating to the application process should be directed to the Strategic Infrastructure Development Section of An Bord Pleanála (Tel. 01-8588100).

A person may question the validity of any decision by the Board on a proposed road development by way of an application for judicial review under the Rules of the Superior Courts (and in particular Order 84 of the Rules of the Superior Courts contained in S.I. No. 15 of 1986 as amended) and in accordance with sections 50, 50A and 50B of the Planning and Development Act 2000 (as amended).

Practical information on the review mechanism can also be accessed under the heading: "Legal Notices - Judicial Review Notice" on An Bord Pleanála website www.pleanala.ie. This information is also available on the Citizens Information Service website www.citizensinformation.ie.

Date of erection of site notice: 07/04/2022

Signed:

Aidan Gallagher

Head of Bus Connects Dublin Infrastructure,

National Transport Authority

SCHEDULE (EXTRACT) PART I Lands Being Permanently Acquired

Number on map	Quantity	y, Description and	Owners or Reputed	Lessees or Reputed	Occupiers
deposited at	situ	ation of land	Owners	Lessees	
NTA					
1030(1).1e	Area (Ha):	0.02975	VARIOUS – SEE	VARIOUS – SEE	VARIOUS – SEE
	Area (m2):	297.5	WEBSITE FOR	WEBSITE FOR	WEBSITE FOR
	Description:	Private Landings	DETAILS	DETAILS	DETAILS
	County:	Dublin			2211120
	Address:	Landing at			
		Mornington Park,			
		Malahide Road,			
		Artane, Dublin 5			

F-15



719109, 738273

11

12

LANDS BEING PERMANENTLY ACQUIRED* * SCHEDULE PART I (Shaded in Grey)





National Transport Authority

Clongriffin to City Centre Core Bus Corridor Scheme Compulsory Purchase Order 2022

Land Acquisition Map

1	Rev.	Date	Description	Appr.
	M01	08/03/22	ISSUED FOR PLANNING APPLICATION	CA
J	$\overline{}$			

Li	ands to be Compulsorily Acq	uired Server Map	
Blamey Stone Public H	ouses Ltd., EBS Designated Activity Company, The Estate of Michael B	Bourke	
Designed: ME	File Name:	Drawing No.	Rev.
Drawn: JH	BCIDA-CPO-PDV_SP-0001_XX_00-DR-GG-0037	_	
01 1 1 1 1 1	Scale: 1:500 (A3)	0001-SM-0037	M01
Checked: MB	Scale: 1:500 (A3)		







CLONGRIFFIN TO CITY CENTRE CORE BUS CORRIDOR SCHEME COMPULSORY PURCHASE ORDER 2022 SITE NOTICE

NOTICE IS HEREBY GIVEN THAT THE NATIONAL TRANSPORT AUTHORITY HAS MADE:

CLONGRIFFIN TO CITY CENTRE CORE BUS CORRIDOR SCHEME COMPULSORY PURCHASE ORDER 2022

WHICH IS BEING SUBMITTED TO AN BORD PLEANÁLA FOR CONFIRMATION

IF CONFIRMED, THIS ORDER WILL AUTHORISE THE NATIONAL TRANSPORT AUTHORITY TO ACQUIRE COMPULSORILY THE FOLLOWING LAND AS DESCRIBED IN PART I OF THE SCHEDULE (SEE ACCOMPANYING EXTRACT) FOR THE PURPOSES OF CONSTRUCTION OF THE CLONGRIFFIN TO CITY CENTRE CORE BUS CORRIDOR SCHEME FOR THE PURPOSES OF FACILITATING PUBLIC TRANSPORT, AND TOGETHER WITH ALL ANCILLARY AND CONSEQUENTIAL WORKS ASSOCIATED THEREWITH.

A copy of the order and of the maps referred to in it may be seen at:

National Transport Authority
Dún Scéine
Harcourt Lane
Dublin 2
D02 WT20

An Bord Pleanála, 64 Marlborough Street, Dublin 1, D01 V902

on working days between the hours of 9:15am and 5:30pm from Thursday 07th of April 2022 to Thursday 02nd June 2022.

A copy of the order and of the maps referred to in it are also available on the National Transport Authority website for the Clongriffin to City Centre Core Bus Corridor Scheme at: www.clongriffinscheme.ie

Any objection to the order should be made in writing to An Bord Pleanála (Strategic Infrastructure Division), 64 Marlborough Street, Dublin 1, D01 V902, so as to reach the said Board before 5.30pm on the 02nd day of June 2022.

Additional information in relation to the Clongriffin to City Centre Core Bus Corridor Scheme including a copy of the Environmental Impact Assessment Report (EIAR) and the Natura Impact Statement (NIS) are also available at the above location for inspection and/or purchase (in the case of the EIAR/NIS) and for inspection and downloading on the above mentioned website. Submissions/observations may be made in writing to An Bord Pleanála in relation to (i) the likely effects on the environment of the proposed road development, if carried out, (ii) the implications of the proposed road development, if carried out, for proper planning and sustainable development in the area in which it is proposed to situate the proposed road development, and (iii) the likely significant effects of the proposed road development on a European site between **Thursday 07**th **April** and **Thursday 02**nd **June 2022.** Any submissions/observations must be accompanied by a fee of €0 (except for certain prescribed bodies) and must be received by the Board not later than 5.30 p.m. on the 2nd June 2022.

Such submissions/observations must also include the following information:

- The name of the person making the submission or observation, the name of the person acting on his or her behalf, if any, and the address to which any correspondence relating the application should be sent,
- The subject matter of the submission or observation, and

• The reasons, consideration and arguments on which the submission or observation is based in full (Article 217 of the Planning and Development Regulations 2001, as amended, refers)

Submissions/observations can also be made on the An Bord Pleanála website at the following address: https://online.pleanala.ie/en-ie/sid/observation. Any enquiries relating to the application process should be directed to the Strategic Infrastructure Development Section of An Bord Pleanála (Tel. 01-8588100).

A person may question the validity of any decision by the Board on a proposed road development by way of an application for judicial review under the Rules of the Superior Courts (and in particular Order 84 of the Rules of the Superior Courts contained in S.I. No. 15 of 1986 as amended) and in accordance with sections 50, 50A and 50B of the Planning and Development Act 2000 (as amended).

Practical information on the review mechanism can also be accessed under the heading: "Legal Notices - Judicial Review Notice" on An Bord Pleanála website www.pleanala.ie. This information is also available on the Citizens Information Service website www.citizensinformation.ie.

Signed: Date of erection of site notice: 07/04/2022

Aidan Gallagher

Head of Bus Connects Dublin Infrastructure,

National Transport Authority

SCHEDULE (EXTRACT) PART I

Lands Being Permanently Acquired

Number on map deposited at NTA	Quantity, Description and situation of land		Owners or Reputed Owners	Lessees or Reputed Lessees	Occupiers
1028(1).1f	Area (Ha): Area (m2): Description: County: Address:	0.16545 1654.5 Recreational Dublin Green space adjoining Pinebrook Estate, Malahide Road, Dublin 5	Minister for Public Expenditure & Reform, Abbey Properties Ltd., c/o State Property Unit, Government Buildings, Upper Merrion Street, Dublin 2, D02R583	None	Dublin City Council, Civic Offices, Wood Quay, Dublin 8, D08 RF3F Owner(s)

F-16

© Ordnance Survey Ireland/ Government of Ireland. All rights reserved. Licence Number 2022/OSi_NMA_180 National Transport Authority OSI Mapping has been adjusted in accordance with survey evidence. 718984, 737993 302 300 298 294 292 10 11 Malahide Road 1028(1).1f 121a Saint David's 108 109 142a 35 120 110 142 36 119 141 Pinebrook Road 37 111 118 Pinebrook Grove 112 O.S. Ref: 117 3132-24 139 39 116 40 719040, 738212 138 Legend: Private rights to be temporarily restricted or otherwise interfered with listed in the Public rights of way to be restricted or otherwise interfered with listed in the Private rights to be restricted or Public rights of way to be extinguished listed in the SCHEDULE PART III (Section A) Private rights to be acquired listed in the SCHEDULE PART IV (Section A) otherwise interfered with listed in the SCHEDULE PART IV (Section B) LANDS BEING TEMPORARILY ACQUIRED** LANDS BEING PERMANENTLY ACQUIRED* **SCHEDULE PART II (Shaded in Grey) * SCHEDULE PART I (Shaded in Grey) SCHEDULE PART III (Section B) SCHEDULE PART IV (Section C) 1001(2).2d 1001(1).1d Lands to be Compulsorily Acquired Server Map Rev. Date Description M01 08/03/22 ISSUED FOR PLANNING APPLICATION **Clongriffin to City Centre Core Bus Corridor Scheme National Transport Authority Compulsory Purchase Order 2022** Údarás Náisiúnta Iompair 0001-SM-0035 1:500 (A3) 08/03/22 Land Acquisition Map National Transport Authority







CLONGRIFFIN TO CITY CENTRE CORE BUS CORRIDOR SCHEME COMPULSORY PURCHASE ORDER 2022 SITE NOTICE

NOTICE IS HEREBY GIVEN THAT THE NATIONAL TRANSPORT AUTHORITY HAS MADE:

CLONGRIFFIN TO CITY CENTRE CORE BUS CORRIDOR SCHEME COMPULSORY PURCHASE ORDER 2022

WHICH IS BEING SUBMITTED TO AN BORD PLEANÁLA FOR CONFIRMATION

IF CONFIRMED, THIS ORDER WILL AUTHORISE THE NATIONAL TRANSPORT AUTHORITY TO ACQUIRE COMPULSORILY THE FOLLOWING LAND AS DESCRIBED IN PART I AND PART II OF THE SCHEDULE (SEE ACCOMPANYING EXTRACT) FOR THE PURPOSES OF CONSTRUCTION OF THE CLONGRIFFIN TO CITY CENTRE CORE BUS CORRIDOR SCHEME FOR THE PURPOSES OF FACILITATING PUBLIC TRANSPORT, AND TOGETHER WITH ALL ANCILLARY AND CONSEQUENTIAL WORKS ASSOCIATED THEREWITH.

A copy of the order and of the maps referred to in it may be seen at:

National Transport Authority
Dún Scéine
Harcourt Lane
Dublin 2
D02 WT20

An Bord Pleanála, 64 Marlborough Street, Dublin 1, D01 V902

on working days between the hours of 9:15am and 5:30pm from Thursday 07th of April 2022 to Thursday 02nd June 2022.

A copy of the order and of the maps referred to in it are also available on the National Transport Authority website for the Clongriffin to City Centre Core Bus Corridor Scheme at: www.clongriffinscheme.ie

Any objection to the order should be made in writing to An Bord Pleanála (Strategic Infrastructure Division), 64 Marlborough Street, Dublin 1, D01 V902, so as to reach the said Board before 5.30pm on the 02nd day of June 2022.

Additional information in relation to the Clongriffin to City Centre Core Bus Corridor Scheme including a copy of the Environmental Impact Assessment Report (EIAR) and the Natura Impact Statement (NIS) are also available at the above location for inspection and/or purchase (in the case of the EIAR/NIS) and for inspection and downloading on the above mentioned website. Submissions/observations may be made in writing to An Bord Pleanála in relation to (i) the likely effects on the environment of the proposed road development, if carried out, (ii) the implications of the proposed road development, if carried out, for proper planning and sustainable development in the area in which it is proposed to situate the proposed road development, and (iii) the likely significant effects of the proposed road development on a European site between **Thursday 07**th **April** and **Thursday 02**nd **June 2022.** Any submissions/observations must be accompanied by a fee of €50 (except for certain prescribed bodies) and must be received by the Board not later than 5.30 p.m. on the 2nd June 2022.

Such submissions/observations must also include the following information:

- The name of the person making the submission or observation, the name of the person acting on his or her behalf, if any, and the address to which any correspondence relating the application should be sent,
- The subject matter of the submission or observation, and
- The reasons, consideration and arguments on which the submission or observation is based in full (Article 217 of the Planning and Development Regulations 2001, as amended, refers)

Submissions/observations can also be made on the An Bord Pleanála website at the following address: https://online.pleanala.ie/en-ie/sid/observation. Any enquiries relating to the application process should be directed to the Strategic Infrastructure Development Section of An Bord Pleanála (Tel. 01-8588100).

A person may question the validity of any decision by the Board on a proposed road development by way of an application for judicial review under the Rules of the Superior Courts (and in particular Order 84 of the Rules of the Superior Courts contained in S.I. No. 15 of 1986 as amended) and in accordance with sections 50, 50A and 50B of the Planning and Development Act 2000 (as amended).

Practical information on the review mechanism can also be accessed under the heading: "Legal Notices - Judicial Review Notice" on An Bord Pleanála website www.pleanala.ie. This information is also available on the Citizens Information Service website www.citizensinformation.ie.

Signed:

Aidan Sally

Date of erection of site notice: 07/04/2022

Aidan Gallagher

Head of Bus Connects Dublin Infrastructure,

National Transport Authority

SCHEDULE (EXTRACT) PART I Lands Being Permanently Acquired

		y, Description and nation of land	Owners or Reputed Owners	Lessees or Reputed Lessees	Occupiers
1029(1).1f	Area (Ha): Area (m2): Description: County: Address:	0.07731 773.1 Recreational Dublin Plot of ground adjoining St. David's Estate, Malahide Road, Dublin 5	Castlethorn Construction Unlimited, Usher House, Main Street, Dundrum, Dublin 14, D14 N7Y8	None	Dublin City Council, Civic Offices, Wood Quay, Dublin 8, D08 RF3F Owner(s)
1029(3).1f	Area (Ha): Area (m2): Description: County: Address:	0.02662 266.2 Recreational Dublin Green Space, St. Davids Estate, Malahide Road, Dublin 5	Castlethorn Construction Unlimited, Usher House, Main Street, Dundrum, Dublin 14, D14 N7Y8	None	Dublin City Council, Civic Offices, Wood Quay, Dublin 8, D08 RF3F Owner(s)

SCHEDIILE (EXTRACT) PART II Lands Reing Temporarily Acquired

Number on map deposited at NTA	Quantity, Description and situation of land		Owners or Reputed Owners	Lessees or Reputed Lessees	Occupiers
1029(2).2f	Area (Ha): Area (m2): Description: County: Address:	0.01278 127.8 Recreational Dublin Plot of ground adjoining St. David's Estate, Malahide Road, Dublin 5	Castlethorn Construction Unlimited, Usher House, Main Street, Dundrum, Dublin 14, D14 N7Y8	None	Dublin City Council, Civic Offices, Wood Quay, Dublin 8, D08 RF3F Owner(s)
1029(4).2f	Area (Ha): Area (m2): Description: County: Address:	0.01173 117.3 Recreational Dublin Green Space, St. Davids Estate, Malahide Road, Dublin 5	Castlethorn Construction Unlimited, Usher House, Main Street, Dundrum, Dublin 14, D14 N7Y8	None	Dublin City Council, Civic Offices, Wood Quay, Dublin 8, D08 RF3F Owner(s)

G-1





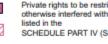












Private rights to be restricted or otherwise interfered with listed in the SCHEDULE PART IV (Section B)



Private rights to be temporarily restricted or otherwise interfered with listed in the SCHEDULE PART IV (Section C)







CLONGRIFFIN TO CITY CENTRE CORE BUS CORRIDOR SCHEME COMPULSORY PURCHASE ORDER 2022 SITE NOTICE

NOTICE IS HEREBY GIVEN THAT THE NATIONAL TRANSPORT AUTHORITY HAS MADE:

CLONGRIFFIN TO CITY CENTRE CORE BUS CORRIDOR SCHEME COMPULSORY PURCHASE ORDER 2022

WHICH IS BEING SUBMITTED TO AN BORD PLEANÁLA FOR CONFIRMATION

IF CONFIRMED, THIS ORDER WILL AUTHORISE THE NATIONAL TRANSPORT AUTHORITY TO ACQUIRE COMPULSORILY THE FOLLOWING LAND AS DESCRIBED IN PART I OF THE SCHEDULE (SEE ACCOMPANYING EXTRACT) FOR THE PURPOSES OF CONSTRUCTION OF THE CLONGRIFFIN TO CITY CENTRE CORE BUS CORRIDOR SCHEME FOR THE PURPOSES OF FACILITATING PUBLIC TRANSPORT, AND TOGETHER WITH ALL ANCILLARY AND CONSEQUENTIAL WORKS ASSOCIATED THEREWITH.

A copy of the order and of the maps referred to in it may be seen at:

National Transport Authority
Dún Scéine
Harcourt Lane
Dublin 2
D02 WT20

An Bord Pleanála, 64 Marlborough Street, Dublin 1, D01 V902

on working days between the hours of 9:15am and 5:30pm from Thursday 07th of April 2022 to Thursday 02nd June 2022.

A copy of the order and of the maps referred to in it are also available on the National Transport Authority website for the Clongriffin to City Centre Core Bus Corridor Scheme at: www.clongriffinscheme.ie

Any objection to the order should be made in writing to An Bord Pleanála (Strategic Infrastructure Division), 64 Marlborough Street, Dublin 1, D01 V902, so as to reach the said Board before 5.30pm on the 02nd day of June 2022.

Additional information in relation to the Clongriffin to City Centre Core Bus Corridor Scheme including a copy of the Environmental Impact Assessment Report (EIAR) and the Natura Impact Statement (NIS) are also available at the above location for inspection and/or purchase (in the case of the EIAR/NIS) and for inspection and downloading on the above mentioned website. Submissions/observations may be made in writing to An Bord Pleanála in relation to (i) the likely effects on the environment of the proposed road development, if carried out, (ii) the implications of the proposed road development, if carried out, for proper planning and sustainable development in the area in which it is proposed to situate the proposed road development, and (iii) the likely significant effects of the proposed road development on a European site between **Thursday 07**th **April** and **Thursday 02**nd **June 2022.** Any submissions/observations must be accompanied by a fee of €0 (except for certain prescribed bodies) and must be received by the Board not later than 5.30 p.m. on the 2nd June 2022.

Such submissions/observations must also include the following information:

- The name of the person making the submission or observation, the name of the person acting on his or her behalf, if any, and the address to which any correspondence relating the application should be sent,
- The subject matter of the submission or observation, and

• The reasons, consideration and arguments on which the submission or observation is based in full (Article 217 of the Planning and Development Regulations 2001, as amended, refers)

Submissions/observations can also be made on the An Bord Pleanála website at the following address: https://online.pleanala.ie/en-ie/sid/observation. Any enquiries relating to the application process should be directed to the Strategic Infrastructure Development Section of An Bord Pleanála (Tel. 01-8588100).

A person may question the validity of any decision by the Board on a proposed road development by way of an application for judicial review under the Rules of the Superior Courts (and in particular Order 84 of the Rules of the Superior Courts contained in S.I. No. 15 of 1986 as amended) and in accordance with sections 50, 50A and 50B of the Planning and Development Act 2000 (as amended).

Practical information on the review mechanism can also be accessed under the heading: "Legal Notices - Judicial Review Notice" on An Bord Pleanála website www.pleanala.ie. This information is also available on the Citizens Information Service website www.citizensinformation.ie.

Signed: Date of erection of site notice: 07/04/2022

Aidan Gallagher

Head of Bus Connects Dublin Infrastructure,

National Transport Authority

SCHEDULE (EXTRACT) PART I

Lands Being Permanently Acquired

Number on map deposited at NTA	Quantity, Description and situation of land		Owners or Reputed Owners	Lessees or Reputed Lessees	Occupiers
1000(16).1f	Area (Ha): Area (m2): Description: County: Address:	0.58319 5831.9 Recreational Dublin Mayfield/Donnycarney Park, Malahide Road, Dublin 5	Dublin City Council, Civic Offices, Wood Quay, Dublin 8, D08 RF3F	None	Owner(s)

© Ordnance Survey Ireland/ Government of Ireland. All rights reserved. Licence Number 2022/OSi_NMA_180 National Transport Authority OSI Mapping has been adjusted in accordance with survey evidence. Craigford Avenue 718720, 737621 85 5 205A 325 87 24 22 20 205 Clanmaurice Court 28 26 207 36 60 58 52 50 209 48 44 40 38 29 27 25 211 213 31 Clanree Road 35 33 215 217 219 268 1000(16).1f Malahide Road Saint David's L 4 13 12 Thorndale Grove 14 9*A* 4 3 O.S. Ref: 1 Elm Mount Road Thorndale Drive 3198-04 42 Thorndale Medical 11 12 Centre 2A 718833, 738058 ₹ 300 298 302 40 325 318 316 314 312 310 308 306 304 Legend: Public rights of way to be restricted or otherwise interfered with listed in the Private rights to be restricted or Public rights of way to be extinguished listed in the SCHEDULE PART III (Section A) Private rights to be acquired listed in the SCHEDULE PART IV (Section A) Private rights to be temporarily LANDS BEING TEMPORARILY ACQUIRED** otherwise interfered with listed in the restricted or otherwise interfered with listed in the LANDS BEING PERMANENTLY ACQUIRED* **SCHEDULE PART II (Shaded in Grey) SCHEDULE PART IV (Section B) * SCHEDULE PART I (Shaded in Grey) SCHEDULE PART III (Section B) SCHEDULE PART IV (Section C) 1001(2).2d 1001(1).1d Lands to be Compulsorily Acquired Server Map Rev. Date Description M01 08/03/22 ISSUED FOR PLANNING APPLICATION **Clongriffin to City Centre Core Bus Corridor Scheme National Transport Authority Compulsory Purchase Order 2022** Údarás Náisiúnta Iompair 0001-SM-0040 1:1000 (A3) 08/03/22 Land Acquisition Map National Transport Authority







CLONGRIFFIN TO CITY CENTRE CORE BUS CORRIDOR SCHEME COMPULSORY PURCHASE ORDER 2022 SITE NOTICE

NOTICE IS HEREBY GIVEN THAT THE NATIONAL TRANSPORT AUTHORITY HAS MADE:

CLONGRIFFIN TO CITY CENTRE CORE BUS CORRIDOR SCHEME COMPULSORY PURCHASE ORDER 2022

WHICH IS BEING SUBMITTED TO AN BORD PLEANÁLA FOR CONFIRMATION

IF CONFIRMED, THIS ORDER WILL AUTHORISE THE NATIONAL TRANSPORT AUTHORITY TO ACQUIRE COMPULSORILY THE FOLLOWING LAND AS DESCRIBED IN PART I OF THE SCHEDULE (SEE ACCOMPANYING EXTRACT) FOR THE PURPOSES OF CONSTRUCTION OF THE CLONGRIFFIN TO CITY CENTRE CORE BUS CORRIDOR SCHEME FOR THE PURPOSES OF FACILITATING PUBLIC TRANSPORT, AND TOGETHER WITH ALL ANCILLARY AND CONSEQUENTIAL WORKS ASSOCIATED THEREWITH.

A copy of the order and of the maps referred to in it may be seen at:

National Transport Authority
Dún Scéine
Harcourt Lane
Dublin 2
D02 WT20

An Bord Pleanála, 64 Marlborough Street, Dublin 1, D01 V902

on working days between the hours of 9:15am and 5:30pm from Thursday 07th of April 2022 to Thursday 02nd June 2022.

A copy of the order and of the maps referred to in it are also available on the National Transport Authority website for the Clongriffin to City Centre Core Bus Corridor Scheme at: www.clongriffinscheme.ie

Any objection to the order should be made in writing to An Bord Pleanála (Strategic Infrastructure Division), 64 Marlborough Street, Dublin 1, D01 V902, so as to reach the said Board before 5.30pm on the 02nd day of June 2022.

Additional information in relation to the Clongriffin to City Centre Core Bus Corridor Scheme including a copy of the Environmental Impact Assessment Report (EIAR) and the Natura Impact Statement (NIS) are also available at the above location for inspection and/or purchase (in the case of the EIAR/NIS) and for inspection and downloading on the above mentioned website. Submissions/observations may be made in writing to An Bord Pleanála in relation to (i) the likely effects on the environment of the proposed road development, if carried out, (ii) the implications of the proposed road development, if carried out, for proper planning and sustainable development in the area in which it is proposed to situate the proposed road development, and (iii) the likely significant effects of the proposed road development on a European site between **Thursday 07**th **April** and **Thursday 02**nd **June 2022.** Any submissions/observations must be accompanied by a fee of €0 (except for certain prescribed bodies) and must be received by the Board not later than 5.30 p.m. on the 2nd June 2022.

Such submissions/observations must also include the following information:

- The name of the person making the submission or observation, the name of the person acting on his or her behalf, if any, and the address to which any correspondence relating the application should be sent,
- The subject matter of the submission or observation, and

• The reasons, consideration and arguments on which the submission or observation is based in full (Article 217 of the Planning and Development Regulations 2001, as amended, refers)

Submissions/observations can also be made on the An Bord Pleanála website at the following address: https://online.pleanala.ie/en-ie/sid/observation. Any enquiries relating to the application process should be directed to the Strategic Infrastructure Development Section of An Bord Pleanála (Tel. 01-8588100).

A person may question the validity of any decision by the Board on a proposed road development by way of an application for judicial review under the Rules of the Superior Courts (and in particular Order 84 of the Rules of the Superior Courts contained in S.I. No. 15 of 1986 as amended) and in accordance with sections 50, 50A and 50B of the Planning and Development Act 2000 (as amended).

Practical information on the review mechanism can also be accessed under the heading: "Legal Notices - Judicial Review Notice" on An Bord Pleanála website www.pleanala.ie. This information is also available on the Citizens Information Service website www.citizensinformation.ie.

Date of erection of site notice: 07/04/2022

Signed:

Aidan Gallagher

Head of Bus Connects Dublin Infrastructure,

National Transport Authority

SCHEDULE (EXTRACT) PART I

Lands Being Permanently Acquired

Number on map deposited at NTA	Quantity, De	escription and situation of land	Owners or Reputed Owners	Lessees or Reputed Lessees	Occupiers
1000(16).1f	Area (Ha): Area (m2): Description: County: Address:	0.58319 5831.9 Recreational Dublin Mayfield/Donnycarney Park, Malahide Road, Dublin 5	Dublin City Council, Civic Offices, Wood Quay, Dublin 8, D08 RF3F	None	Owner(s)

© Ordnance Survey Ireland/ Government of Ireland. All rights reserved. Licence Number 2022/OSi_NMA_180 National Transport Authority OSI Mapping has been adjusted in accordance with survey evidence. Craigford Avenue 718720, 737621 85 5 205A 325 87 24 22 20 205 Clanmaurice Court 28 26 207 36 60 58 52 50 209 48 44 40 38 29 27 25 211 213 31 Clanree Road 35 33 215 217 219 268 1000(16).1f Malahide Road Saint David's L 4 13 12 Thorndale Grove 14 9*A* 4 3 O.S. Ref: 1 Elm Mount Road Thorndale Drive 3198-04 42 Thorndale Medical 11 12 Centre 2A 718833, 738058 ₹ 300 298 302 40 325 318 316 314 312 310 308 306 304 Legend: Public rights of way to be restricted or otherwise interfered with listed in the Private rights to be restricted or Public rights of way to be extinguished listed in the SCHEDULE PART III (Section A) Private rights to be acquired listed in the SCHEDULE PART IV (Section A) Private rights to be temporarily LANDS BEING TEMPORARILY ACQUIRED** otherwise interfered with listed in the restricted or otherwise interfered with listed in the LANDS BEING PERMANENTLY ACQUIRED* **SCHEDULE PART II (Shaded in Grey) SCHEDULE PART IV (Section B) * SCHEDULE PART I (Shaded in Grey) SCHEDULE PART III (Section B) SCHEDULE PART IV (Section C) 1001(2).2d 1001(1).1d Lands to be Compulsorily Acquired Server Map Rev. Date Description M01 08/03/22 ISSUED FOR PLANNING APPLICATION **Clongriffin to City Centre Core Bus Corridor Scheme National Transport Authority Compulsory Purchase Order 2022** Údarás Náisiúnta Iompair 0001-SM-0040 1:1000 (A3) 08/03/22 Land Acquisition Map National Transport Authority







CLONGRIFFIN TO CITY CENTRE CORE BUS CORRIDOR SCHEME COMPULSORY PURCHASE ORDER 2022 SITE NOTICE

NOTICE IS HEREBY GIVEN THAT THE NATIONAL TRANSPORT AUTHORITY HAS MADE:

CLONGRIFFIN TO CITY CENTRE CORE BUS CORRIDOR SCHEME COMPULSORY PURCHASE ORDER 2022

WHICH IS BEING SUBMITTED TO AN BORD PLEANÁLA FOR CONFIRMATION

IF CONFIRMED, THIS ORDER WILL AUTHORISE THE NATIONAL TRANSPORT AUTHORITY TO ACQUIRE COMPULSORILY THE FOLLOWING LAND AS DESCRIBED IN PART I OF THE SCHEDULE (SEE ACCOMPANYING EXTRACT) FOR THE PURPOSES OF CONSTRUCTION OF THE CLONGRIFFIN TO CITY CENTRE CORE BUS CORRIDOR SCHEME FOR THE PURPOSES OF FACILITATING PUBLIC TRANSPORT, AND TOGETHER WITH ALL ANCILLARY AND CONSEQUENTIAL WORKS ASSOCIATED THEREWITH.

A copy of the order and of the maps referred to in it may be seen at:

National Transport Authority
Dún Scéine
Harcourt Lane
Dublin 2
D02 WT20

An Bord Pleanála, 64 Marlborough Street, Dublin 1, D01 V902

on working days between the hours of 9:15am and 5:30pm from Thursday 07th of April 2022 to Thursday 02nd June 2022.

A copy of the order and of the maps referred to in it are also available on the National Transport Authority website for the Clongriffin to City Centre Core Bus Corridor Scheme at: www.clongriffinscheme.ie

Any objection to the order should be made in writing to An Bord Pleanála (Strategic Infrastructure Division), 64 Marlborough Street, Dublin 1, D01 V902, so as to reach the said Board before 5.30pm on the 02nd day of June 2022.

Additional information in relation to the Clongriffin to City Centre Core Bus Corridor Scheme including a copy of the Environmental Impact Assessment Report (EIAR) and the Natura Impact Statement (NIS) are also available at the above location for inspection and/or purchase (in the case of the EIAR/NIS) and for inspection and downloading on the above mentioned website. Submissions/observations may be made in writing to An Bord Pleanála in relation to (i) the likely effects on the environment of the proposed road development, if carried out, (ii) the implications of the proposed road development, if carried out, for proper planning and sustainable development in the area in which it is proposed to situate the proposed road development, and (iii) the likely significant effects of the proposed road development on a European site between **Thursday 07**th **April** and **Thursday 02**nd **June 2022.** Any submissions/observations must be accompanied by a fee of €0 (except for certain prescribed bodies) and must be received by the Board not later than 5.30 p.m. on the 2nd June 2022.

Such submissions/observations must also include the following information:

- The name of the person making the submission or observation, the name of the person acting on his or her behalf, if any, and the address to which any correspondence relating the application should be sent,
- The subject matter of the submission or observation, and

• The reasons, consideration and arguments on which the submission or observation is based in full (Article 217 of the Planning and Development Regulations 2001, as amended, refers)

Submissions/observations can also be made on the An Bord Pleanála website at the following address: https://online.pleanala.ie/en-ie/sid/observation. Any enquiries relating to the application process should be directed to the Strategic Infrastructure Development Section of An Bord Pleanála (Tel. 01-8588100).

A person may question the validity of any decision by the Board on a proposed road development by way of an application for judicial review under the Rules of the Superior Courts (and in particular Order 84 of the Rules of the Superior Courts contained in S.I. No. 15 of 1986 as amended) and in accordance with sections 50, 50A and 50B of the Planning and Development Act 2000 (as amended).

Practical information on the review mechanism can also be accessed under the heading: "Legal Notices - Judicial Review Notice" on An Bord Pleanála website www.pleanala.ie. This information is also available on the Citizens Information Service website www.citizensinformation.ie.

Date of erection of site notice: 07/04/2022

Signed:

Aidan Gallagher

Head of Bus Connects Dublin Infrastructure,

National Transport Authority

SCHEDULE (EXTRACT) PART I

Lands Being Permanently Acquired

Number on map deposited at NTA	Quantity, Do	escription and situation of land	Owners or Reputed Owners	Lessees or Reputed Lessees	Occupiers
1000(16).1f	Area (Ha): Area (m2): Description: County: Address:	0.58319 5831.9 Recreational Dublin Mayfield/Donnycarney Park, Malahide Road, Dublin 5	Dublin City Council, Civic Offices, Wood Quay, Dublin 8, D08 RF3F	None	Owner(s)

© Ordnance Survey Ireland/ Government of Ireland. All rights reserved. Licence Number 2022/OSi_NMA_180 National Transport Authority OSI Mapping has been adjusted in accordance with survey evidence. Craigford Avenue 718720, 737621 85 5 205A 325 87 24 22 20 205 Clanmaurice Court 28 26 207 36 60 58 52 50 209 48 44 40 38 29 27 25 211 213 31 Clanree Road 35 33 215 217 219 268 1000(16).1f Malahide Road Saint David's L 4 13 12 Thorndale Grove 14 9*A* 3 4 O.S. Ref: 1 Elm Mount Road Thorndale Drive 3198-04 42 Thorndale Medical 11 12 Centre 2A 718833, 738058 ₹ 300 298 302 40 325 318 316 314 312 310 308 306 304 Legend: Public rights of way to be restricted or otherwise interfered with listed in the Private rights to be restricted or Public rights of way to be extinguished listed in the SCHEDULE PART III (Section A) Private rights to be acquired listed in the SCHEDULE PART IV (Section A) Private rights to be temporarily LANDS BEING TEMPORARILY ACQUIRED** otherwise interfered with listed in the restricted or otherwise interfered with listed in the LANDS BEING PERMANENTLY ACQUIRED* **SCHEDULE PART II (Shaded in Grey) SCHEDULE PART IV (Section B) * SCHEDULE PART I (Shaded in Grey) SCHEDULE PART III (Section B) SCHEDULE PART IV (Section C) 1001(2).2d 1001(1).1d Lands to be Compulsorily Acquired Server Map Rev. Date Description M01 08/03/22 ISSUED FOR PLANNING APPLICATION **Clongriffin to City Centre Core Bus Corridor Scheme National Transport Authority Compulsory Purchase Order 2022** Údarás Náisiúnta Iompair 0001-SM-0040 1:1000 (A3) 08/03/22 Land Acquisition Map National Transport Authority







CLONGRIFFIN TO CITY CENTRE CORE BUS CORRIDOR SCHEME COMPULSORY PURCHASE ORDER 2022 SITE NOTICE

NOTICE IS HEREBY GIVEN THAT THE NATIONAL TRANSPORT AUTHORITY HAS MADE:

CLONGRIFFIN TO CITY CENTRE CORE BUS CORRIDOR SCHEME COMPULSORY PURCHASE ORDER 2022

WHICH IS BEING SUBMITTED TO AN BORD PLEANÁLA FOR CONFIRMATION

IF CONFIRMED, THIS ORDER WILL AUTHORISE THE NATIONAL TRANSPORT AUTHORITY TO ACQUIRE COMPULSORILY THE FOLLOWING LAND AS DESCRIBED IN PART I OF THE SCHEDULE (SEE ACCOMPANYING EXTRACT) FOR THE PURPOSES OF CONSTRUCTION OF THE CLONGRIFFIN TO CITY CENTRE CORE BUS CORRIDOR SCHEME FOR THE PURPOSES OF FACILITATING PUBLIC TRANSPORT, AND TOGETHER WITH ALL ANCILLARY AND CONSEQUENTIAL WORKS ASSOCIATED THEREWITH.

A copy of the order and of the maps referred to in it may be seen at:

National Transport Authority
Dún Scéine
Harcourt Lane
Dublin 2
D02 WT20

An Bord Pleanála, 64 Marlborough Street, Dublin 1, D01 V902

on working days between the hours of 9:15am and 5:30pm from Thursday 07th of April 2022 to Thursday 02nd June 2022.

A copy of the order and of the maps referred to in it are also available on the National Transport Authority website for the Clongriffin to City Centre Core Bus Corridor Scheme at: www.clongriffinscheme.ie

Any objection to the order should be made in writing to An Bord Pleanála (Strategic Infrastructure Division), 64 Marlborough Street, Dublin 1, D01 V902, so as to reach the said Board before 5.30pm on the 02nd day of June 2022.

Additional information in relation to the Clongriffin to City Centre Core Bus Corridor Scheme including a copy of the Environmental Impact Assessment Report (EIAR) and the Natura Impact Statement (NIS) are also available at the above location for inspection and/or purchase (in the case of the EIAR/NIS) and for inspection and downloading on the above mentioned website. Submissions/observations may be made in writing to An Bord Pleanála in relation to (i) the likely effects on the environment of the proposed road development, if carried out, (ii) the implications of the proposed road development, if carried out, for proper planning and sustainable development in the area in which it is proposed to situate the proposed road development, and (iii) the likely significant effects of the proposed road development on a European site between **Thursday 07**th **April** and **Thursday 02**nd **June 2022.** Any submissions/observations must be accompanied by a fee of €0 (except for certain prescribed bodies) and must be received by the Board not later than 5.30 p.m. on the 2nd June 2022.

Such submissions/observations must also include the following information:

- The name of the person making the submission or observation, the name of the person acting on his or her behalf, if any, and the address to which any correspondence relating the application should be sent,
- The subject matter of the submission or observation, and

• The reasons, consideration and arguments on which the submission or observation is based in full (Article 217 of the Planning and Development Regulations 2001, as amended, refers)

Submissions/observations can also be made on the An Bord Pleanála website at the following address: https://online.pleanala.ie/en-ie/sid/observation. Any enquiries relating to the application process should be directed to the Strategic Infrastructure Development Section of An Bord Pleanála (Tel. 01-8588100).

A person may question the validity of any decision by the Board on a proposed road development by way of an application for judicial review under the Rules of the Superior Courts (and in particular Order 84 of the Rules of the Superior Courts contained in S.I. No. 15 of 1986 as amended) and in accordance with sections 50, 50A and 50B of the Planning and Development Act 2000 (as amended).

Practical information on the review mechanism can also be accessed under the heading: "Legal Notices - Judicial Review Notice" on An Bord Pleanála website www.pleanala.ie. This information is also available on the Citizens Information Service website www.citizensinformation.ie.

Signed: Date of erection of site notice: 07/04/2022

Aidan Gallagher

Head of Bus Connects Dublin Infrastructure,

National Transport Authority

SCHEDULE (EXTRACT) PART I

Lands Being Permanently Acquired

Number on map deposited at NTA	Quantity, De	escription and situation of land	Owners or Reputed Owners	Lessees or Reputed Lessees	Occupiers
1000(16).1f	Area (Ha): Area (m2): Description: County: Address:	0.58319 5831.9 Recreational Dublin Mayfield/Donnycarney Park, Malahide Road, Dublin 5	Dublin City Council, Civic Offices, Wood Quay, Dublin 8, D08 RF3F	None	Owner(s)

© Ordnance Survey Ireland/ Government of Ireland. All rights reserved. Licence Number 2022/OSi_NMA_180 National Transport Authority OSI Mapping has been adjusted in accordance with survey evidence. Craigford Avenue 718720, 737621 85 5 205A 325 87 24 22 20 205 Clanmaurice Court 28 26 207 36 60 58 52 50 209 48 44 40 38 29 27 25 211 213 31 Clanree Road 35 33 215 217 219 268 1000(16).1f Malahide Road Saint David's L 4 13 12 Thorndale Grove 14 9*A* 4 3 O.S. Ref: 1 Elm Mount Road Thorndale Drive 3198-04 42 Thorndale Medical 11 12 Centre 2A 718833, 738058 ₹ 300 298 302 40 325 318 316 314 312 310 308 306 304 Legend: Public rights of way to be restricted or otherwise interfered with listed in the Private rights to be restricted or Public rights of way to be extinguished listed in the SCHEDULE PART III (Section A) Private rights to be acquired listed in the SCHEDULE PART IV (Section A) Private rights to be temporarily LANDS BEING TEMPORARILY ACQUIRED** otherwise interfered with listed in the restricted or otherwise interfered with listed in the LANDS BEING PERMANENTLY ACQUIRED* **SCHEDULE PART II (Shaded in Grey) SCHEDULE PART IV (Section B) * SCHEDULE PART I (Shaded in Grey) SCHEDULE PART III (Section B) SCHEDULE PART IV (Section C) 1001(2).2d 1001(1).1d Lands to be Compulsorily Acquired Server Map Rev. Date Description M01 08/03/22 ISSUED FOR PLANNING APPLICATION **Clongriffin to City Centre Core Bus Corridor Scheme National Transport Authority Compulsory Purchase Order 2022** Údarás Náisiúnta Iompair 0001-SM-0040 1:1000 (A3) 08/03/22 Land Acquisition Map National Transport Authority







CLONGRIFFIN TO CITY CENTRE CORE BUS CORRIDOR SCHEME COMPULSORY PURCHASE ORDER 2022 SITE NOTICE

NOTICE IS HEREBY GIVEN THAT THE NATIONAL TRANSPORT AUTHORITY HAS MADE:

CLONGRIFFIN TO CITY CENTRE CORE BUS CORRIDOR SCHEME COMPULSORY PURCHASE ORDER 2022

WHICH IS BEING SUBMITTED TO AN BORD PLEANÁLA FOR CONFIRMATION

IF CONFIRMED, THIS ORDER WILL AUTHORISE THE NATIONAL TRANSPORT AUTHORITY TO ACQUIRE COMPULSORILY THE FOLLOWING LAND AS DESCRIBED IN PART I OF THE SCHEDULE (SEE ACCOMPANYING EXTRACT) FOR THE PURPOSES OF CONSTRUCTION OF THE CLONGRIFFIN TO CITY CENTRE CORE BUS CORRIDOR SCHEME FOR THE PURPOSES OF FACILITATING PUBLIC TRANSPORT, AND TOGETHER WITH ALL ANCILLARY AND CONSEQUENTIAL WORKS ASSOCIATED THEREWITH.

A copy of the order and of the maps referred to in it may be seen at:

National Transport Authority
Dún Scéine
Harcourt Lane
Dublin 2
D02 WT20

An Bord Pleanála, 64 Marlborough Street, Dublin 1, D01 V902

on working days between the hours of 9:15am and 5:30pm from Thursday 07th of April 2022 to Thursday 02nd June 2022.

A copy of the order and of the maps referred to in it are also available on the National Transport Authority website for the Clongriffin to City Centre Core Bus Corridor Scheme at: www.clongriffinscheme.ie

Any objection to the order should be made in writing to An Bord Pleanála (Strategic Infrastructure Division), 64 Marlborough Street, Dublin 1, D01 V902, so as to reach the said Board before 5.30pm on the 02nd day of June 2022.

Additional information in relation to the Clongriffin to City Centre Core Bus Corridor Scheme including a copy of the Environmental Impact Assessment Report (EIAR) and the Natura Impact Statement (NIS) are also available at the above location for inspection and/or purchase (in the case of the EIAR/NIS) and for inspection and downloading on the above mentioned website. Submissions/observations may be made in writing to An Bord Pleanála in relation to (i) the likely effects on the environment of the proposed road development, if carried out, (ii) the implications of the proposed road development, if carried out, for proper planning and sustainable development in the area in which it is proposed to situate the proposed road development, and (iii) the likely significant effects of the proposed road development on a European site between **Thursday 07**th **April** and **Thursday 02**nd **June 2022**. Any submissions/observations must be accompanied by a fee of €0 (except for certain prescribed bodies) and must be received by the Board not later than 5.30 p.m. on the 2nd June 2022.

Such submissions/observations must also include the following information:

- The name of the person making the submission or observation, the name of the person acting on his or her behalf, if any, and the address to which any correspondence relating the application should be sent,
- The subject matter of the submission or observation, and

• The reasons, consideration and arguments on which the submission or observation is based in full (Article 217 of the Planning and Development Regulations 2001, as amended, refers)

Submissions/observations can also be made on the An Bord Pleanála website at the following address: https://online.pleanala.ie/en-ie/sid/observation. Any enquiries relating to the application process should be directed to the Strategic Infrastructure Development Section of An Bord Pleanála (Tel. 01-8588100).

A person may question the validity of any decision by the Board on a proposed road development by way of an application for judicial review under the Rules of the Superior Courts (and in particular Order 84 of the Rules of the Superior Courts contained in S.I. No. 15 of 1986 as amended) and in accordance with sections 50, 50A and 50B of the Planning and Development Act 2000 (as amended).

Practical information on the review mechanism can also be accessed under the heading: "Legal Notices - Judicial Review Notice" on An Bord Pleanála website www.pleanala.ie. This information is also available on the Citizens Information Service website www.citizensinformation.ie.

Date of erection of site notice: 07/04/2022

Signed:

Aidan Gallagher

Head of Bus Connects Dublin Infrastructure,

National Transport Authority

SCHEDULE (EXTRACT) PART I

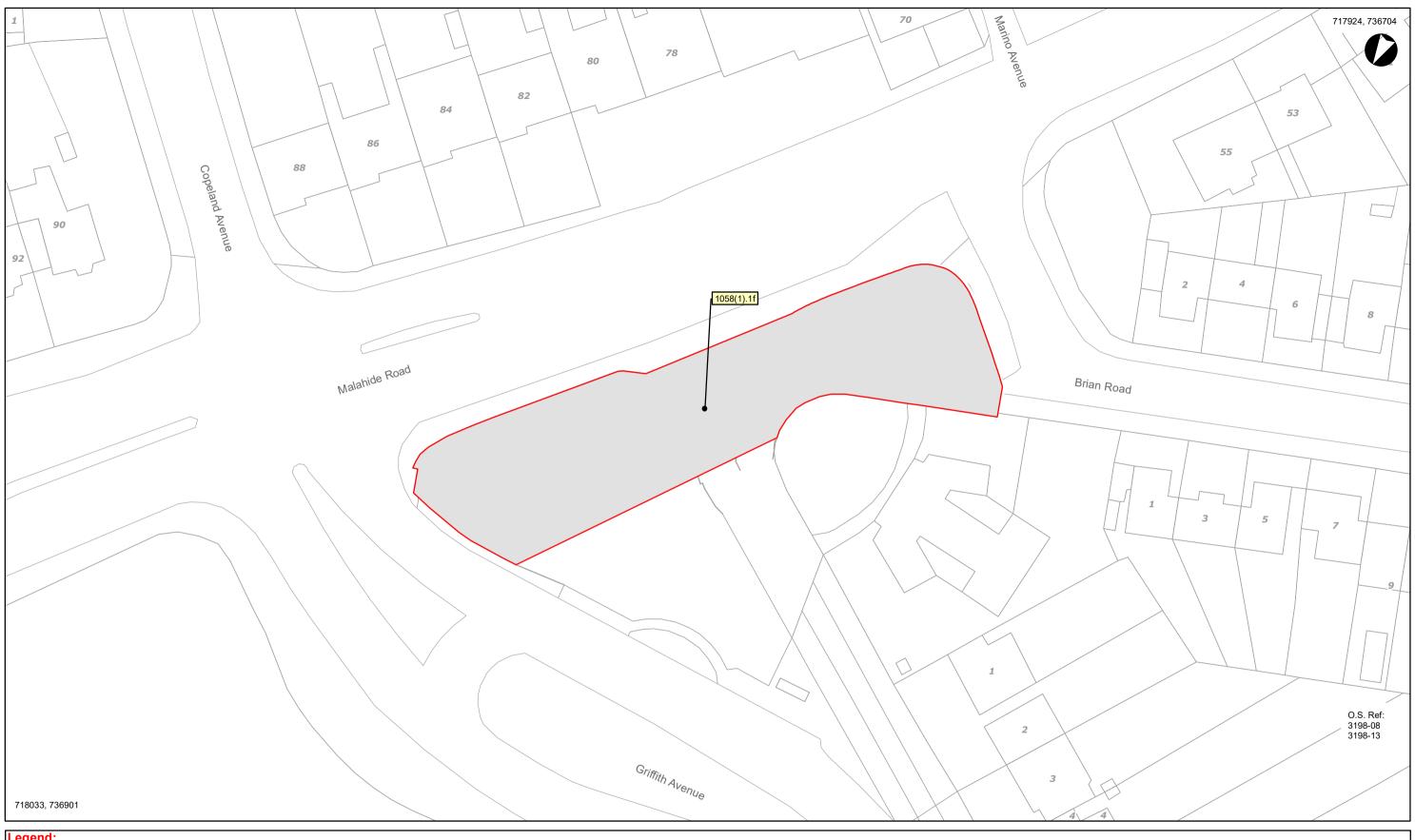
Lands Being Permanently Acquired

Number on map deposited at		y, Description and lation of land	Owners or Reputed Owners	Lessees or Reputed Lessees	Occupiers
NTA	Sitt	ation of failu	Owners	Lessees	
1058(1).1f	Area (Ha): Area (m2): Description: County: Address:	0.13724 1372.4 Recreational Dublin Ground at junction of Malahide Road and Griffith Avenue, Dublin 3	Dublin City Council, Civic Offices, Wood Quay, Dublin 8, D08 RF3F St. Laurence O'Toole Diocesan Trust, Archbishop's House, Drumcondra Road Lower, Dublin 9, D09 H4C2	Dublin City Council, Civic Offices, Wood Quay, Dublin 8, D08 RF3F	Owner(s)

I-20

OSI Mapping has been adjusted in accordance with survey evidence.

© Ordnance Survey Ireland/ Government of Ireland. All rights reserved. Licence Number 2022/OSi_NMA_180 National Transport Authority





LANDS BEING PERMANENTLY ACQUIRED*

* SCHEDULE PART I (Shaded in Grey)



LANDS BEING TEMPORARILY ACQUIRED**
**SCHEDULE PART II (Shaded in Grey)



Public rights of way to be extinguished listed in the SCHEDULE PART III (Section A)

Public rights of way to be restricted or otherwise interfered with listed in the SCHEDULE PART III (Section B)



Private rights to be acquired listed in the SCHEDULE PART IV (Section A)



Private rights to be restricted or otherwise interfered with listed in the SCHEDULE PART IV (Section B)



Private rights to be temporarily restricted or otherwise interfered with listed in the SCHEDULE PART IV (Section C)



National Transport Authority

Clongriffin to City Centre Core Bus Corridor Scheme Compulsory Purchase Order 2022 Land Acquisition Map

Rev.	Date	Description	Appr.
M01	08/03/22	ISSUED FOR PLANNING APPLICATION	CA

 Lands to be Compulsorily Acquired Server Map

 Dubin City Council, St. Laurence O'Toole Discessan Trust

 Designed: ME Drawn: JH BCIDA-CPO-PDV_SP-0001_XX_00-DR-GG-0067
 Drawing No.

 Checked: MB Scale: 1:500 (A3)
 0001-SM-0067

 Approved: CA Date: 08/03/22
 Date: 08/03/22







CLONGRIFFIN TO CITY CENTRE CORE BUS CORRIDOR SCHEME COMPULSORY PURCHASE ORDER 2022 SITE NOTICE

NOTICE IS HEREBY GIVEN THAT THE NATIONAL TRANSPORT AUTHORITY HAS MADE:

CLONGRIFFIN TO CITY CENTRE CORE BUS CORRIDOR SCHEME COMPULSORY PURCHASE ORDER 2022

WHICH IS BEING SUBMITTED TO AN BORD PLEANÁLA FOR CONFIRMATION

IF CONFIRMED, THIS ORDER WILL AUTHORISE THE NATIONAL TRANSPORT AUTHORITY TO ACQUIRE COMPULSORILY THE FOLLOWING LAND AS DESCRIBED IN PART I OF THE SCHEDULE (SEE ACCOMPANYING EXTRACT) FOR THE PURPOSES OF CONSTRUCTION OF THE CLONGRIFFIN TO CITY CENTRE CORE BUS CORRIDOR SCHEME FOR THE PURPOSES OF FACILITATING PUBLIC TRANSPORT, AND TOGETHER WITH ALL ANCILLARY AND CONSEQUENTIAL WORKS ASSOCIATED THEREWITH.

A copy of the order and of the maps referred to in it may be seen at:

National Transport Authority
Dún Scéine
Harcourt Lane
Dublin 2
D02 WT20

An Bord Pleanála, 64 Marlborough Street, Dublin 1, D01 V902

on working days between the hours of 9:15am and 5:30pm from Thursday 07th of April 2022 to Thursday 02nd June 2022.

A copy of the order and of the maps referred to in it are also available on the National Transport Authority website for the Clongriffin to City Centre Core Bus Corridor Scheme at: www.clongriffinscheme.ie

Any objection to the order should be made in writing to An Bord Pleanála (Strategic Infrastructure Division), 64 Marlborough Street, Dublin 1, D01 V902, so as to reach the said Board before 5.30pm on the 02nd day of June 2022.

Additional information in relation to the Clongriffin to City Centre Core Bus Corridor Scheme including a copy of the Environmental Impact Assessment Report (EIAR) and the Natura Impact Statement (NIS) are also available at the above location for inspection and/or purchase (in the case of the EIAR/NIS) and for inspection and downloading on the above mentioned website. Submissions/observations may be made in writing to An Bord Pleanála in relation to (i) the likely effects on the environment of the proposed road development, if carried out, (ii) the implications of the proposed road development, if carried out, for proper planning and sustainable development in the area in which it is proposed to situate the proposed road development, and (iii) the likely significant effects of the proposed road development on a European site between **Thursday 07**th **April** and **Thursday 02**nd **June 2022.** Any submissions/observations must be accompanied by a fee of €0 (except for certain prescribed bodies) and must be received by the Board not later than 5.30 p.m. on the 2nd June 2022.

Such submissions/observations must also include the following information:

- The name of the person making the submission or observation, the name of the person acting on his or her behalf, if any, and the address to which any correspondence relating the application should be sent,
- The subject matter of the submission or observation, and

• The reasons, consideration and arguments on which the submission or observation is based in full (Article 217 of the Planning and Development Regulations 2001, as amended, refers)

Submissions/observations can also be made on the An Bord Pleanála website at the following address: https://online.pleanala.ie/en-ie/sid/observation. Any enquiries relating to the application process should be directed to the Strategic Infrastructure Development Section of An Bord Pleanála (Tel. 01-8588100).

A person may question the validity of any decision by the Board on a proposed road development by way of an application for judicial review under the Rules of the Superior Courts (and in particular Order 84 of the Rules of the Superior Courts contained in S.I. No. 15 of 1986 as amended) and in accordance with sections 50, 50A and 50B of the Planning and Development Act 2000 (as amended).

Practical information on the review mechanism can also be accessed under the heading: "Legal Notices - Judicial Review Notice" on An Bord Pleanála website www.pleanala.ie. This information is also available on the Citizens Information Service website www.citizensinformation.ie.

Date of erection of site notice: 07/04/2022

Signed:

Aidan Gallagher

Head of Bus Connects Dublin Infrastructure,

National Transport Authority

SCHEDULE (EXTRACT) PART I

Lands Being Permanently Acquired

Number on map deposited at		y, Description and lation of land	Owners or Reputed Owners	Lessees or Reputed Lessees	Occupiers
NTA	Sitt	ation of failu	Owners	Lessees	
1058(1).1f	Area (Ha): Area (m2): Description: County: Address:	0.13724 1372.4 Recreational Dublin Ground at junction of Malahide Road and Griffith Avenue, Dublin 3	Dublin City Council, Civic Offices, Wood Quay, Dublin 8, D08 RF3F St. Laurence O'Toole Diocesan Trust, Archbishop's House, Drumcondra Road Lower, Dublin 9, D09 H4C2	Dublin City Council, Civic Offices, Wood Quay, Dublin 8, D08 RF3F	Owner(s)

I-21




718033, 736901

LANDS BEING PERMANENTLY ACQUIRED*

* SCHEDULE PART I (Shaded in Grey)



LANDS BEING TEMPORARILY ACQUIRED**
**SCHEDULE PART II (Shaded in Grey)



Public rights of way to be restricted or otherwise interfered with listed in the SCHEDULE PART III (Section B)



Private rights to be acquired listed in the SCHEDULE PART IV (Section A)



Private rights to be restricted or otherwise interfered with listed in the SCHEDULE PART IV (Section B)



Private rights to be temporarily restricted or otherwise interfered with listed in the SCHEDULE PART IV (Section C)



National Transport Authority

Clongriffin to City Centre Core Bus Corridor Scheme Compulsory Purchase Order 2022 Land Acquisition Map


82

84

86

Malahide Road

88



 Lands to be Compulsorily Acquired Server Map

 Dublin City Council, St. Laurence O'Toole Discessan Trust

 Designed: ME Drawn: JH BCIDA-CPO-PDV_SP-0001_XX_00-DR-GG-0067
 File Name: Drawn: JH BCIDA-CPO-PDV_SP-0001_XX_00-DR-GG-0067
 Drawning No. 0001-SM-0067
 Rev. 0001-SM-0067

 Checked: MB Scale: 1:500 (A3)
 0001-SM-0067
 M01







CLONGRIFFIN TO CITY CENTRE CORE BUS CORRIDOR SCHEME COMPULSORY PURCHASE ORDER 2022 SITE NOTICE

NOTICE IS HEREBY GIVEN THAT THE NATIONAL TRANSPORT AUTHORITY HAS MADE:

THE NATIONAL TRANSPORT AUTHORITY CLONGRIFFIN TO CITY CENTRE CORE BUS CORRIDOR SCHEME

COMPULSORY PURCHASE ORDER 2022

WHICH IS BEING SUBMITTED TO AN BORD PLEANÁLA FOR CONFIRMATION

IF CONFIRMED, THIS ORDER WILL AUTHORISE THE NATIONAL TRANSPORT AUTHORITY TO ACQUIRE COMPULSORILY THE FOLLOWING LAND AND/OR RIGHTS DESCRIBED IN PART I AND PART II OF THE SCHEDULE (SEE ACCOMPANYING EXTRACTS) FOR THE PURPOSES OF CONSTRUCTION OF THE CLONGRIFFIN TO CITY CENTRE CORE BUS CORRIDOR SCHEME FOR THE PURPOSES OF FACILITATING PUBLIC TRANSPORT, AND TOGETHER WITH ALL ANCILLARY AND CONSEQUENTIAL WORKS ASSOCIATED THEREWITH.

A copy of the order and of the maps referred to in it may be seen at:

National Transport Authority
Dún Scéine
Harcourt Lane
Dublin 2
D02 WT20

An Bord Pleanála, 64 Marlborough Street, Dublin 1, D01 V902

on working days between the hours of 9:15am and 5:30pm from Thursday 07th of April 2022 to Thursday 02nd June 2022.

A copy of the order and of the maps referred to in it are also available on the National Transport Authority website for the Clongriffin to City Centre Core Bus Corridor Scheme at: www.clongriffinscheme.ie

Any objection to the order should be made in writing to An Bord Pleanála (Strategic Infrastructure Division), 64 Marlborough Street, Dublin 1, D01 V902, so as to reach the said Board before 5.30pm on the 02nd day of June 2022.

Additional information in relation to the Clongriffin to City Centre Core Bus Corridor Scheme including a copy of the Environmental Impact Assessment Report (EIAR) and the Natura Impact Statement (NIS) are also available at the above location for inspection and/or purchase (in the case of the EIAR/NIS) and for inspection and downloading on the above mentioned website. Submissions/observations may be made in writing to An Bord Pleanála in relation to (i) the likely effects on the environment of the proposed road development, if carried out, (ii) the implications of the proposed road development, if carried out, for proper planning and sustainable development in the area in which it is proposed to situate the proposed road development, and (iii) the likely significant effects of the proposed road development on a European site between **Thursday 07**th **April** and **Thursday 02**nd **June 2022.** Any submissions/observations must be accompanied by a fee of €0 (except for certain prescribed bodies) and must be received by the Board not later than 5.30 p.m. on the 2nd June 2022. Such submissions/observations must also include the following information:

- The name of the person making the submission or observation, the name of the person acting on his or her behalf, if any, and the address to which any correspondence relating the application should be sent,
- The subject matter of the submission or observation, and

• The reasons, consideration and arguments on which the submission or observation is based in full (Article 217 of the Planning and Development Regulations 2001, as amended, refers)

Submissions/observations can also be made on the An Bord Pleanála website at the following address: https://online.pleanala.ie/en-ie/sid/observation. Any enquiries relating to the application process should be directed to the Strategic Infrastructure Development Section of An Bord Pleanála (Tel. 01-8588100).

A person may question the validity of any decision by the Board on a proposed road development by way of an application for judicial review under the Rules of the Superior Courts (and in particular Order 84 of the Rules of the Superior Courts contained in S.I. No. 15 of 1986 as amended) and in accordance with sections 50, 50A and 50B of the Planning and Development Act 2000 (as amended).

Practical information on the review mechanism can also be accessed under the heading: "Legal Notices - Judicial Review Notice" on An Bord Pleanála website www.pleanala.ie. This information is also available on the Citizens Information Service website www.citizensinformation.ie.

Date of erection of site notice: 07/04/2022

Signed:

Aidan Gallagher

Head of Bus Connects Dublin Infrastructure,

National Transport Authority

SCHEDULE (EXTRACT) PART I Lands Being Permanently Acquired

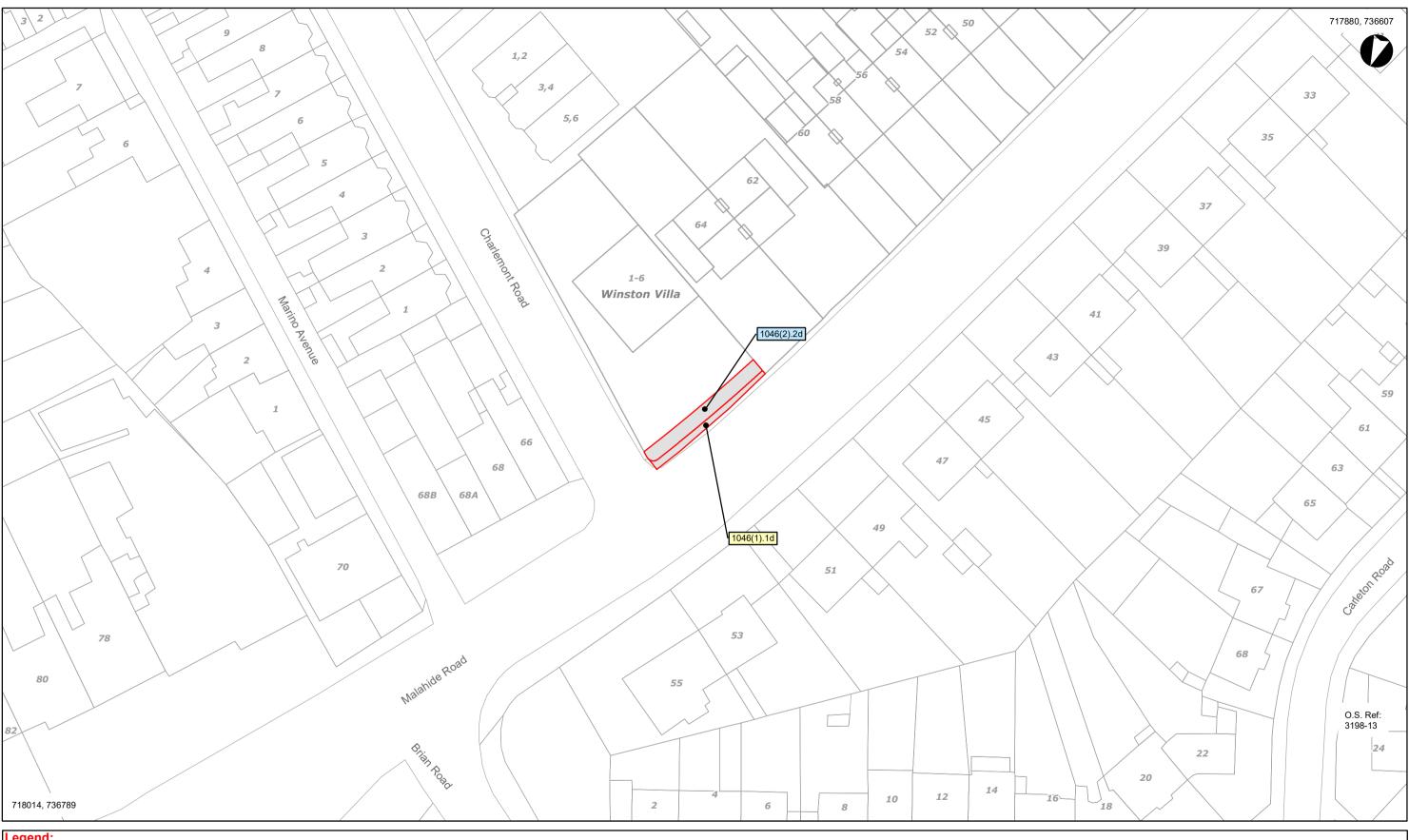
Number on map deposited at NTA		y, Description and nation of land	Owners or Reputed Owners	Lessees or Reputed Lessees	Occupiers
1046(1).1d	Area (Ha): Area (m2): Description: County: Address:	0.00398 39.8 House Garden Dublin Winston Villa Apartments, Charlemont Road, Dublin 3	VARIOUS – SEE WEBSITE FOR DETAILS	SEE WEBSITE FOR DETAILS	VARIOUS – SEE WEBSITE FOR DETAILS

SCHEDULE (EXTRACT) PART II

Lands Reing Temporarily Acquired

Number on map deposited at NTA		y, Description and nation of land	Owners or Reputed Owners	Lessees or Reputed Lessees	Occupiers
1046(2).2d	Area (Ha): Area (m2): Description: County: Address:	0.00398 39.8 House Garden Dublin Winston Villa Apartments, Charlemont Road, Dublin 3	VARIOUS – SEE WEBSITE FOR DETAILS	SEE WEBSITE FOR DETAILS	VARIOUS – SEE WEBSITE FOR DETAILS

I-22





LANDS BEING PERMANENTLY ACQUIRED*
* SCHEDULE PART I (Shaded in Grey)



LANDS BEING TEMPORARILY ACQUIRED**
**SCHEDULE PART II (Shaded in Grey)



Public rights of way to be extinguished listed in the SCHEDULE PART III (Section A)





Private rights to be acquired listed in the SCHEDULE PART IV (Section A)



Private rights to be restricted or otherwise interfered with listed in the SCHEDULE PART IV (Section B)



Private rights to be temporarily restricted or otherwise interfered with listed in the SCHEDULE PART IV (Section C)



National Transport Authority

Clongriffin to City Centre Core Bus Corridor Scheme Compulsory Purchase Order 2022 Land Acquisition Map

7	Rev.	Date	Description	Appr.	
	M01	08/03/22	ISSUED FOR PLANNING APPLICATION	CA	The Ow
					Desig
					Chec
J	\vdash				Appro

Lands to be Compulsorily Acquired Server Map

The Owner, Independent Trustee Company Limited, The Owner, The Owner, The Owner, The Owner, Mr. Tom O'Neill

Designed: ME | File Name:
Drawn: JH | BCIDA-CPO-PDV_SP-0001_XX_00-DR-GG-0055
Checked: MB | Scale: 1:500 (A3) | M01

Approved: CA | Date: 08/03/22









CLONGRIFFIN TO CITY CENTRE CORE BUS CORRIDOR SCHEME COMPULSORY PURCHASE ORDER 2022

NOTICE OF RESTRICTION OF OR INTERFERENCE WITH EXISTING PUBLIC RIGHT OF WAY

SITE NOTICE

NOTICE IS HEREBY GIVEN THAT THE NATIONAL TRANSPORT AUTHORITY HAS MADE:

THE NATIONAL TRANSPORT AUTHORITY CLONGRIFFIN TO CITY CENTRE CORE BUS CORRIDOR SCHEME COMPULSORY PURCHASE ORDER 2022

WHICH IS BEING SUBMITTED TO AN BORD PLEANÁLA FOR CONFIRMATION

IF CONFIRMED, THIS ORDER WILL AUTHORISE THE NATIONAL TRANSPORT AUTHORITY TO RESTRICT OR OTHERWISE INTERFERE WITH THE FOLLOWING PUBLIC RIGHT OF WAY AS DESCRIBED IN PART III (SECTION B) OF THE SCHEDULE (EXTRACT BELOW).

SCHEDULE (EXTRACT) PART III (Section B)

Reference on the deposited map at the nominated office locations or NTA website	Description of public rights of way to be restricted or otherwise interfered with
BA	All rights of vehicular traffic (except pedal cycles or other bicycles) over that section of the public right of way on Haverty Road and St Aidans Park Road in the County of Dublin and between the lines BA1 and BA2, shown coloured green on the Deposit Map reference 0001-DM-0011.

A copy of the order and of the maps referred to in it are also available on the National Transport Authority website for the Clongriffin to City Centre Core Bus Corridor Scheme at: www.clongriffinscheme.ie

Any objection to the order should be made in writing to An Bord Pleanála (Strategic Infrastructure Division), 64 Marlborough Street, Dublin 1, D01 V902, so as to reach the said Board before 5.30pm on the 02nd day of June 2022.

Additional information in relation to the Clongriffin to City Centre Core Bus Corridor Scheme including a copy of the Environmental Impact Assessment Report (EIAR) and the Natura Impact Statement (NIS) are also available at the above location for inspection and/or purchase (in the case of the EIAR/NIS) and for inspection and downloading on the above mentioned website. Submissions/observations may be made in writing to An Bord Pleanála in relation to (i) the likely effects on the environment of the proposed road development, if carried out, (ii) the implications of the proposed road development, if carried out, for proper planning and sustainable development in the area in which it is proposed to situate the proposed road development, and (iii) the likely significant effects of the proposed road development on a European site between **Thursday 07**th **April** and **Thursday 02**nd **June 2022.** Any submissions/observations must be

accompanied by a fee of \in 50 (except for certain prescribed bodies) and must be received by the Board not later than 5.30 p.m. on the 2^{nd} June 2022.

Such submissions/observations must also include the following information:

- The name of the person making the submission or observation, the name of the person acting on his or her behalf, if any, and the address to which any correspondence relating the application should be sent,
- The subject matter of the submission or observation, and
- The reasons, consideration and arguments on which the submission or observation is based in full (Article 217 of the Planning and Development Regulations 2001, as amended, refers)

Submissions/observations can also be made on the An Bord Pleanála website at the following address: https://online.pleanala.ie/en-ie/sid/observation. Any enquiries relating to the application process should be directed to the Strategic Infrastructure Development Section of An Bord Pleanála (Tel. 01-8588100).

A person may question the validity of any decision by the Board on a proposed road development by way of an application for judicial review under the Rules of the Superior Courts (and in particular Order 84 of the Rules of the Superior Courts contained in S.I. No. 15 of 1986 as amended) and in accordance with sections 50, 50A and 50B of the Planning and Development Act 2000 (as amended).

Practical information on the review mechanism can also be accessed under the heading: "Legal Notices - Judicial Review Notice" on An Bord Pleanála website www.pleanala.ie. This information is also available on the Citizens Information Service website www.citizensinformation.ie.

Signed:

Hidasall

Date of erection of site notice: 07/04/2022

Aidan Gallagher

Head of Bus Connects Dublin Infrastructure,

National Transport Authority





Public rights of way to be restricted or otherwise interfered with listed in the SCHEDULE PART III (Section B)

