

Legend

Clongriffin to City Centre Core Bus Corridor Scheme

A) R107 Malahide Road/Mayne River Avenue 3-arm Priority Junction

B) R107 Malahide Road/R139 Northern Cross Route Extension/R139 Clarehall Avenue 4-arm Signalised Junction

This drawing is not to be used in whole or in part other than for the intended purpose and project as defined on this drawing. Contains Irish Public Sector Data licensed under a Creative Commons Attribution 4.0 International (CCBY4.0) licence



B) R107 MALAHIDE ROAD/R139 NORTHERN CROSS ROUTE EXTENSION/R139 CLAREHALL AVENUE 4-ARM SIGNALISED

Project Ireland 2040

Rev	Date	Drn	Chk'd	App'd	Description	Ic
M01	Nov 2021	LF	GM	SMcG	ISSUE FOR PHASE 4 : PLANNING]
						l
						1
						Б
						┢

		Consultant Ja ARUP	scob
9/11/2021	Scale @ A3	Drawn	Checked
	1:600	LF	GM

bs YST(A Drawn LF Checked GM

BUSCONNECTS DUBLIN
CORE BUS CORRIDORS INFRASTRUCTURE WORKS

Clongriffin to City Centre Core Bus Corridor Scheme Figure 6.6 Aerial Views of Key Junctions





This drawing is not to be used in whole or in part other than for the intended purpose and project as defined on this drawing. Contains Irish Public Sector Data licensed under a Creative Commons Attribution 4.0 International (CCBY4.0) licence

BAR SCALE

Clongriffin to City Centre Core Bus Corridor Scheme

A) R107 Malahide Road/Clarehall Shopping Centre 3-arm Signalised Junction

B) R107 Malahide Road/Belcamp Lane 3-arm Priority Junction

B) R107 MALAHIDE ROAD/BELCAMP LANE 3-ARM PRIORITY JUNCTION

Ø
Project
Ireland 2040
Building Ireland's
Future

Rev	Date	Drn	CPKI	App'd	Description	1
Rev	Date	DIII	Cliku	App u	Description	l۰
M01	Nov 2021	LF	GM	SMcG	ISSUE FOR PHASE 4 : PLANNING	L
						1
						1
-				-		Ł
_						占
						ľ
						Ъ

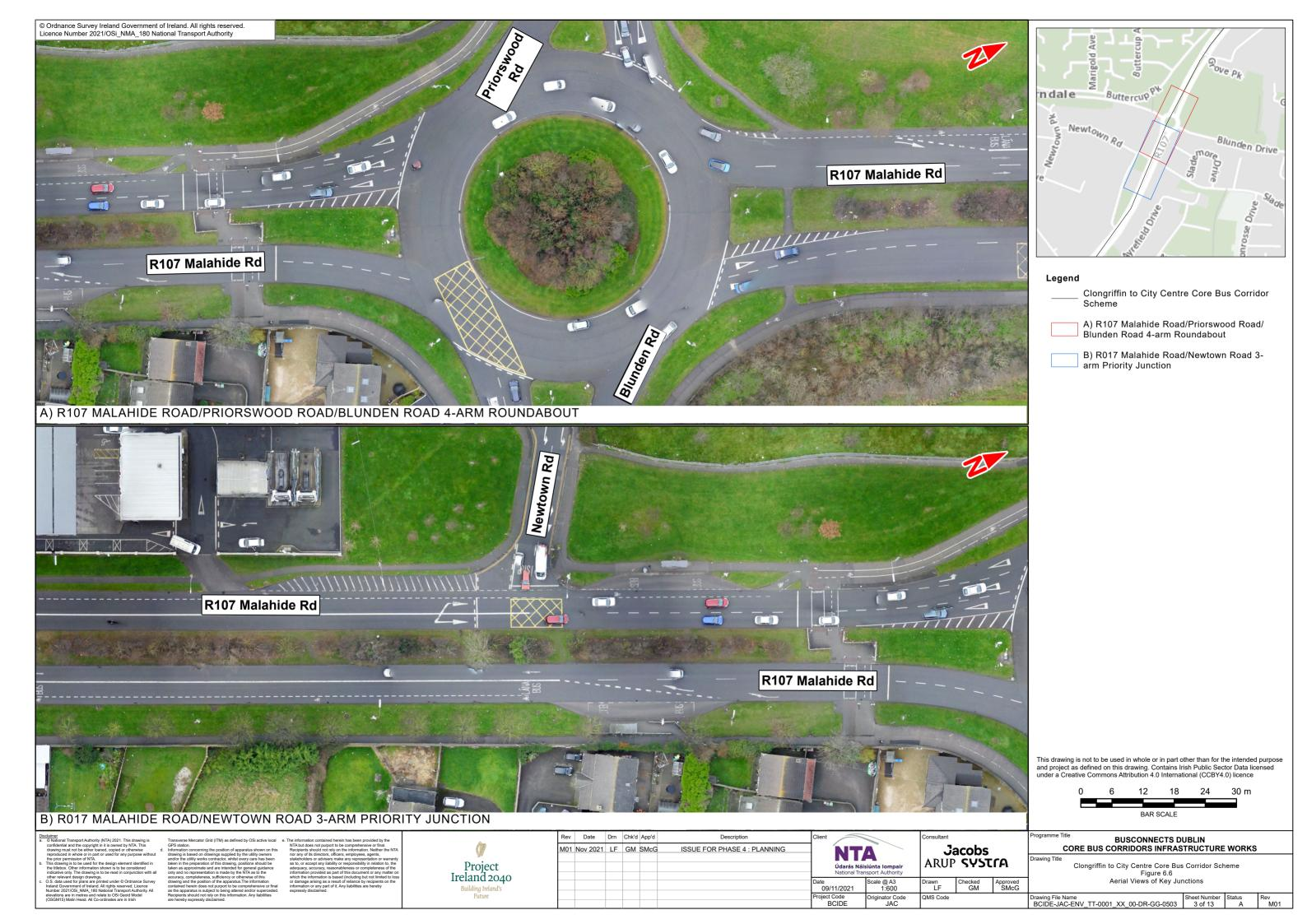
nt Common of the	Consulta	
	siúnta lompair esport Authority	AR
9/11/2021	Scale @ A3 1:600	Drawn LF

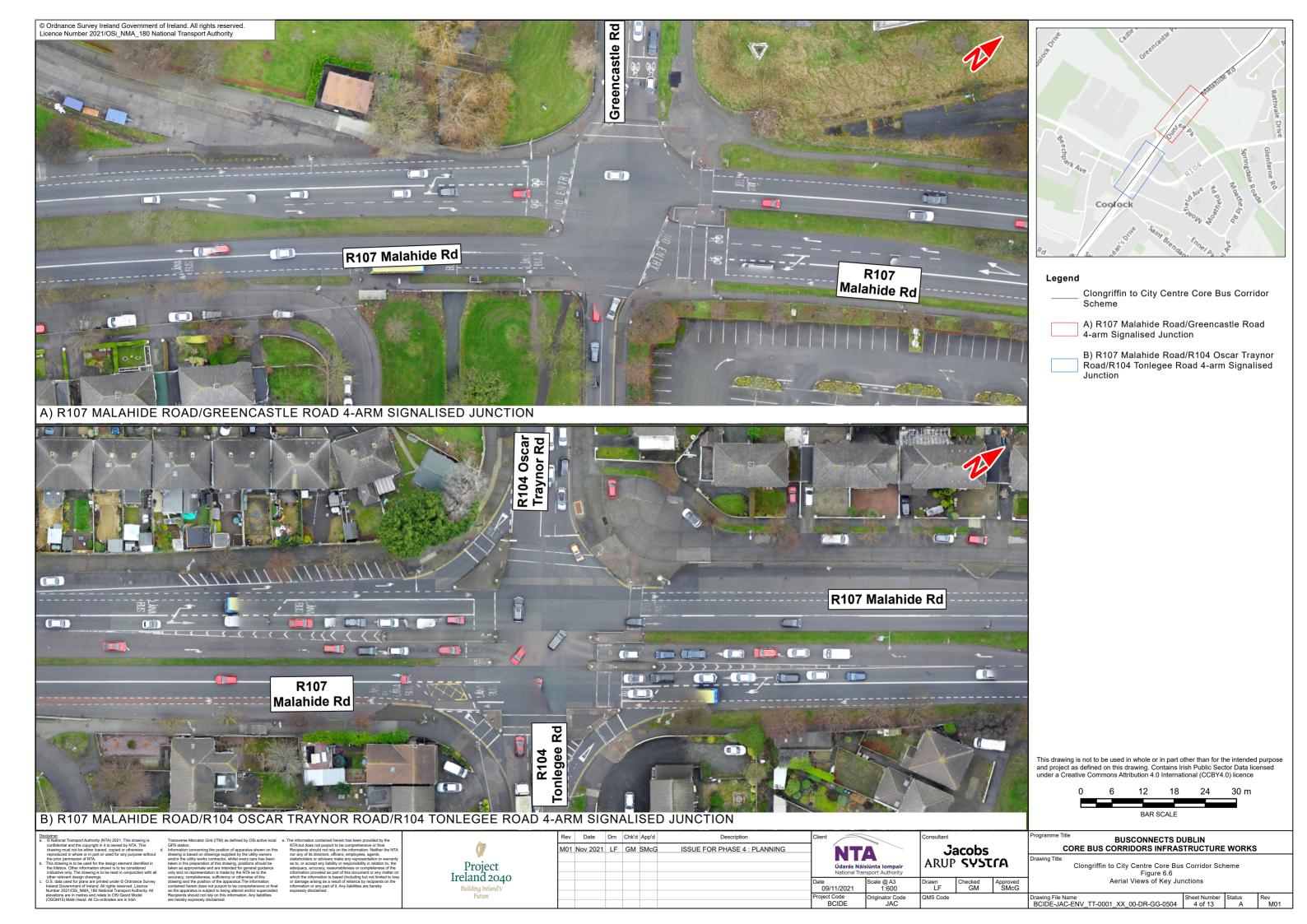
Jacobs UP SYSTIA

Drawn LF Checked GM BUSCONNECTS DUBLIN
CORE BUS CORRIDORS INFRASTRUCTURE WORKS

Newtown

Clongriffin to City Centre Core Bus Corridor Scheme Figure 6.6 Aerial Views of Key Junctions







Legend

Clongriffin to City Centre Core Bus Corridor Scheme

A) R107 Malahide Road/Brookville Park 4-arm Priority Junction

B) R107 Malahide Road/Ardlea Road/R808 Gracefield Road 4-arm Roundabout



This drawing is not to be used in whole or in part other than for the intended purpose and project as defined on this drawing. Contains Irish Public Sector Data licensed under a Creative Commons Attribution 4.0 International (CCBY4.0) licence



B) R107 MALAHIDE ROAD/ARDLEA ROAD/R808 GRACEFIELD ROAD 4-ARM ROUNDABOUT

Irelai

	Rev	Date	Drn	Chk'd	App'd	Description
	M01	Nov 2021	LF	GM	SMcG	ISSUE FOR PHASE 4 : PLANNING
roject						
and 2040						
lding Ireland's						

nt		ľ
	NTA	l
	Údarás Náisiúnta Iompair	l
	National Transport Authority	

1:600 Drawn LF ate 09/11/2021

Jacobs ARUP SYSTIA

Checked GM

Title BUSCONNECTS DUBLIN CORE BUS CORRIDORS INFRASTRUCTURE WORKS

Clongriffin to City Centre Core Bus Corridor Scheme Figure 6.6 Aerial Views of Key Junctions



Legend

Clongriffin to City Centre Core Bus Corridor Scheme

A) R107 Malahide Road/Kilmore Road 3-arm Signalised Junction

B) R107 Malahide Road/Killester Road/St David's Wood 4-arm Signalised Junction



This drawing is not to be used in whole or in part other than for the intended purpose and project as defined on this drawing. Contains Irish Public Sector Data licensed under a Creative Commons Attribution 4.0 International (CCBY4.0) licence



B) R107 MALAHIDE ROAD/KILLESTER ROAD/ST DAVID'S WOOD 4-ARM SIGNALISED JUNCTION

Project Ireland 2040

Rev	Date	Drn	Chk'd	App'd	Description	Client	
M01	Nov 2021	LF	GM	SMcG	ISSUE FOR PHASE 4 : PLANNING		NT
							Údarás N National Tr
						Date 09/1	1/2021

ent	
	NTA
	Údarás Náisiúnta Iompair
	National Transport Authority

Drawn LF

Scale @ A3 1:600

Jacobs

ARUP SYSTIA Checked GM

Title BUSCONNECTS DUBLIN CORE BUS CORRIDORS INFRASTRUCTURE WORKS

Clongriffin to City Centre Core Bus Corridor Scheme Figure 6.6 Aerial Views of Key Junctions

Drawing File Name BCIDE-JAC-ENV_TT-0001_XX_00-DR-GG-0506 Sheet Number 6 of 13





This drawing is not to be used in whole or in part other than for the intended purpose and project as defined on this drawing. Contains Irish Public Sector Data licensed under a Creative Commons Attribution 4.0 International (CCBY4.0) licence



Project
Ireland 2040
Building Ireland's

	Rev	Date	Drn	Chk'd	App'd	Description	CI
	M01	Nov 2021	LF	GM	SMcG	ISSUE FOR PHASE 4 : PLANNING	
							l
							l
							Da
- 1							L

	Consultant
Údarás Náisiúnta lompair National Transport Authority	ARU

1:600

Jacobs IP SYSTIA Drawn LF

Checked GM

Title BUSCONNECTS DUBLIN CORE BUS CORRIDORS INFRASTRUCTURE WORKS

Donnycarney

arm Signalised Junction

Signalised Junction

Clongriffin to City Centre Core Bus Corridor Scheme

A) R107 Malahide Road/Elm Mount Road 3-

B) R107 Malahide Road/R103 Collins Avenue/Collins Avenue East 4-arm

Clanronald R&

Clongriffin to City Centre Core Bus Corridor Scheme Figure 6.6 Aerial Views of Key Junctions



A) R107 MALAHIDE ROAD/ELM ROAD 3-ARM PRIORITY JUNCTION



Donnycarney Clancated

Legend

Clongriffin to City Centre Core Bus Corridor Scheme

A) R107 Malahide Road/Elm Road 3-arm Priority Junction

B) R107 Malahide Road/Donnycarney Church Car Park 3-arm Priority Junction

This drawing is not to be used in whole or in part other than for the intended purpose and project as defined on this drawing. Contains Irish Public Sector Data licensed under a Creative Commons Attribution 4.0 International (CCBY4.0) licence



Ø
Project
Ireland 2040
Building Ireland's
Euteren

Rev	Date	Drn	Chk'd	App'd	Description
M01	Nov 2021	LF	GM	SMcG	ISSUE FOR PHASE 4 : PLANNING

ient		
	NTA	
	Údarás Náisiúnta Iompair	
	National Transport Authority	

Jacobs ARUP SYSTIA ate 09/11/2021 Scale @ A3 1:600

Drawn LF Checked GM Title BUSCONNECTS DUBLIN CORE BUS CORRIDORS INFRASTRUCTURE WORKS

Clongriffin to City Centre Core Bus Corridor Scheme Figure 6.6 Aerial Views of Key Junctions

Drawing File Name
BCIDE-JAC-ENV_TT-0001_XX_00-DR-GG-0508
Sheet Number
8 of 13







Casino pk Cand Box

Legend

_ Clongriffin to City Centre Core Bus Corridor Scheme

A) R107 Malahide Road/Clancarthy Road 3arm Priority Junction

B) R107 Malahide Road/Donnycarney Road 3-arm Priority Junction

This drawing is not to be used in whole or in part other than for the intended purpose and project as defined on this drawing. Contains Irish Public Sector Data licensed under a Creative Commons Attribution 4.0 International (CCBY4.0) licence



B) R107 MALAHIDE ROAD/DONNYCARNEY ROAD 3-ARM PRIORITY JUNCTION

Disclaimer

a. National Transport Authority (NTA) 2021. This drawing is confidential and the copyright in it is owned by NTA. This drawing must not be either loaned, copied or otherwise reproduced in whole or in part or used for any purpose with

- reproduced in whole or in part or used for any purpose without the prior permission of NTA.

 This drawing is to be used for the design element identified in the titlebox. Other information shown is to be considered indicative only. The drawing is to be read in conjunction with all other relevant design drawing.
- other relevant design drawings.

 O. S. data used for plans are printed under © Ordnance Sur Ireland Government of Ireland. All rights reserved. Licence Number 2021/IOSI MMA, 180 National Transport Authority, elevations are in metres and relate to OSI Geoid Model (OSGM/SI) Malin Head All Coverinsets are in Irish.
- Intervense horizont visit of timy as centred by Cot active boost extension of the control of t
- 1. The information contained herein has been provided by the NTA but does not purport to be comprehensive of refal. Recipients should not rely on the information. Neither the NTA nor any of fix directors, officers, employees, agent, stakeholders or advisers make any representation or warranty as to, or accept any faibility or reprosebility in relation to, the adequacy, accuracy, reasonableness or completeness of the which the information is based (including but not limited to loss or damage arising as a result of reliance by recipients on the information or any part of 1.4 nyl stabilities are hereby.

Project
Ireland 2040
Building Ireland's
Enture

	Rev	Date	Drn	Chk'd	App'd	Description
	M01	Nov 2021	LF	GM	SMcG	ISSUE FOR PHASE 4 : PLANNING
)						

ent		C
	NTA	
	Údarás Náisiúnta Iompair	
	National Transport Authority	

ate 09/11/2021 Jacobs
ARUP SYSTIA

Scale @ A3
1:600

STANDARD Checked Approvious SM


LF GM SM

Checked Approved

ogramme Title	BUSCONNECTS DUBLIN
С	ORE BUS CORRIDORS INFRASTRUCTURE WORK
rawing Title	
	Clongriffin to City Centre Core Bus Corridor Scheme

Figure 6.6

Aerial Views of Key Junctions





Clancat Nazareth House and

Legend

Clongriffin to City Centre Core Bus Corridor Scheme

A) R107 Malahide Road/Casino Park 3-arm Signalised Junction

B) R107 Malahide Road/Nazareth House/ Clontarf Golf Club 4-arm Priority Junction

This drawing is not to be used in whole or in part other than for the intended purpose and project as defined on this drawing. Contains Irish Public Sector Data licensed under a Creative Commons Attribution 4.0 International (CCBY4.0) licence



B) R107 MALAHIDE ROAD/NAZARETH HOUSE/CLONTARF GOLF CLUB 4-ARM PRIORITY JUNCTION

Ø
Project
Ireland 2040
Building Ireland's
Future

Rev	Date	Drn	Chk'd	App'd	Description	c
M01	Nov 2021	LF	GM	SMcG	ISSUE FOR PHASE 4 : PLANNING]
						l
						ł
						D
						L

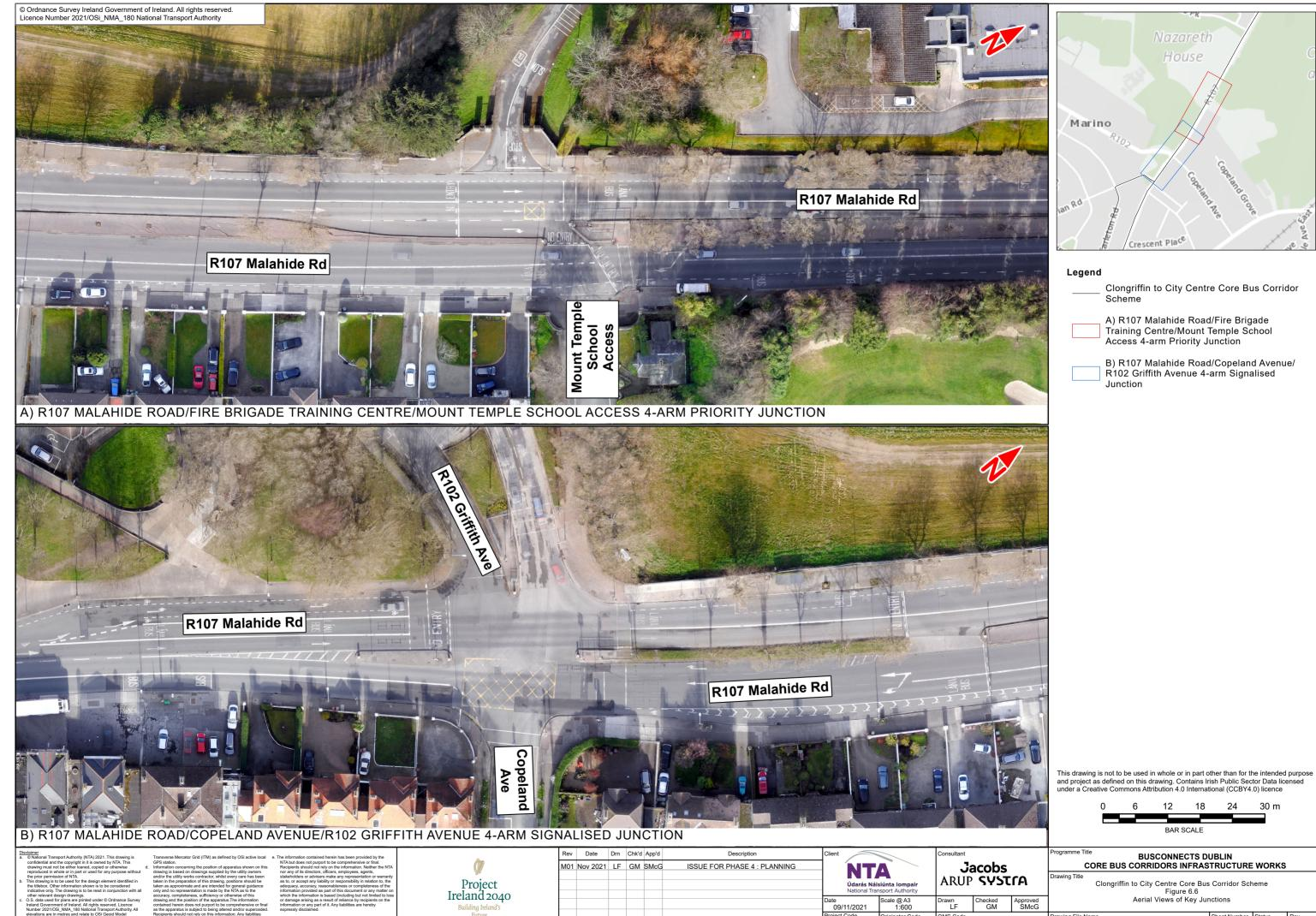
	Consultant
Vidarás Náisiúnta Iompair National Transport Authority	Jaco ARUP SV

Checked Approved SMcG 1:600 Drawn LF

bs **YSTſA** Title BUSCONNECTS DUBLIN CORE BUS CORRIDORS INFRASTRUCTURE WORKS

Clongriffin to City Centre Core Bus Corridor Scheme Figure 6.6 Aerial Views of Key Junctions

Drawing File Name
BCIDE-JAC-ENV_TT-0001_XX_00-DR-GG-0510
Sheet Number
10 of 13



Drawing File Name
BCIDE-JAC-ENV_TT-0001_XX_00-DR-GG-0511
Sheet Number
11 of 13



A) R107 MALAHIDE ROAD/BRIAN ROAD 3-ARM PRIORITY JUNCTION



Marino Crescent Place

Legend

Clongriffin to City Centre Core Bus Corridor Scheme

A) R107 Malahide Road/Brian Road 3-arm Priority Junction

B) R107 Malahide Road/Charlemont Road 3-arm Priority Junction

This drawing is not to be used in whole or in part other than for the intended purpose and project as defined on this drawing. Contains Irish Public Sector Data licensed under a Creative Commons Attribution 4.0 International (CCBY4.0) licence



Ø
Project
Ireland 2040
Building Ireland's
Future

Client	Description	App'd	Chk'd	Drn	Date	Rev
	ISSUE FOR PHASE 4 : PLANNING	SMcG	GM	LF	Nov 2021	M01
Date						
09/						

	Consultant
Údarás Náisiúnta lompair	Ja
National Transport Authority	ARUP

1:600

acobs SYSTIA Drawn LF Checked GM

Title
BUSCONNECTS DUBLIN
CORE BUS CORRIDORS INFRASTRUCTURE WORKS

Clongriffin to City Centre Core Bus Corridor Scheme Figure 6.6 Aerial Views of Key Junctions

Drawing File Name
BCIDE-JAC-ENV_TT-0001_XX_00-DR-GG-0512
Sheet Number
12 of 13



A) R107 MALAHIDE ROAD/MARINO CRESCENT 3-ARM PRIORITY JUNCTION



Marino Crescent Place Marino Mart Westwood Clon Dart Clon Da

Legend

_ Clongriffin to City Centre Core Bus Corridor Scheme

A) R107 Malahide Road/Marino Crescent 3arm Priority Junction

B) R107 Malahide Road/R105 Clontarf Road/ R105 Marino Mart 3-arm Signalised Junction

This drawing is not to be used in whole or in part other than for the intended purpose and project as defined on this drawing. Contains Irish Public Sector Data licensed under a Creative Commons Attribution 4.0 International (CCBY4.0) licence



B) R107 MALAHIDE ROAD/R105 CLONTARF ROAD/R105 MARINO MART 3-ARM SIGNALISED JUNCTION

a.
■ National Transport Authority (NTA) 2021. This drawing is confidential and the copyright in it is owned by NTA. This drawing must not be either loaned, copied or otherwise reproduced in whole or in part or used for any purpose with the notic permission of NTA.

reproduced in whole or in part or used for any purpose without the prior permission of NT.

This drawing is to be used for the design element identified in the titlebox. Other information shown is to be considered indicative only. The drawing is to be read in conjunction with all other relevant design drawings.

other relevant design drawings.

O.S. data used for plans are printed under @ Ordnance Survi Ireland Government of Ireland. All rights reserved. Licence Number 2021/10Si NMA_180 National Transport Authority. Al elevations are in metres and relate to OSi Geoid Model

Transverse Mercaior Grid (TM) as defined by OSI active local of GPS station.

Information concerning the position of apparatus shown on this drawing is based on drawings supplied by the utility owners and/or the utility works on the utility works of the utility works and the utility owners and/or the utility works should be taken as approximate and are intended for operard judiance only and no representation is made by the NTA as to the accuracy, completeness, sufficiency or determined of this control of the order order of the order order of the order order of the order order of the order order or the order order of the order order or the order order order or the order or the order order or the order order or the order order or the order order order or the order or

he information contained herein has been provided by the NTA but does not journot to be comprehensive or final. Recipients should not rely on the information. Neither the NTA nor any of its directors, officers, employees, agents, stakeholders or advisers make any representation or warranty as to, or accopt any liability or responsibility in relation to, the adequacy, accuracy, reasonableness or completeness of the which the information is based inflorting but not limited to loss or damage arising as a result of reliance by recipients on the information or any part of it. Any liabilities are better?

Ø
Project Ireland 2040
11e1a11u 2040
Building Ireland's
Future

v	Date	Drn	Cnk'a	App.a	Description	10
1 1	Nov 2021	LF	GM	SMcG	ISSUE FOR PHASE 4 : PLANNING	
4						
4						
+						D
+						Ļ

	Consultant
darás Náisiúnta Iompair	Jacobs
ational Transport Authority	ARUP SYSTIA

Programme Title	BUSCONNECTS DUBLIN
CORE BUS	CORRIDORS INFRASTRUCTURE WORKS

e
Clongriffin to City Centre Core Bus Corridor Scheme
Figure 6.6
Aerial Views of Key Junctions

	Figure 6.6
/ed cG	Aerial Views of Key Junctions



